


CITY LEVEL PROJECTS

COMPREHENSIVE HERITAGE

MASTER PLAN

Inventory of Protected and Notified Heritage Structures in Delhi (PART - 1)





Delhi Urban Art Commission

The Delhi Urban Art Commission was set up by an Act of Parliament in 1973 to "advise the Government of India in the matter of preserving, developing and maintaining the aesthetic quality of urban and environmental design within Delhi and to provide advice and guidance to any local body in respect of any project of building operations or engineering operations or any development proposal which affects or is likely to affect the skyline or the aesthetic quality of the surroundings or any public amenity provided therein".



सत्यमेव जयते



Delhi Urban Art Commission

Prof. Dr. P.S.N. Rao	Chairman
Samir Mathur	Member
Abhimanyu Dalal	Member
Sonali Rastogi	Member (till 02.07.2020)
Kamran Rizvi	Member & Addl. Secretary, Ministry of Housing and Urban Affairs (w.e.f 2.01.2020)
Ruby Kaushal	Secretary (w.e.f 1.02.2019)
Vinod Kumar	Secretary (till 31.01.2019)

Duac Staff

Rajeev Kumar Gaur, Amit Mukherji, Manju Anjali, Siddharth Sagar, Neha Chauhan.

DELHI URBAN ART COMMISSION with gratitude duly acknowledges the valuable contributions of the following in making this report:

Organisations/Others

Ministry of Housing and Urban Affairs
Delhi Development Authority
Government of National Capital Territory of Delhi
North Delhi Municipal Corporation
East Delhi Municipal Corporation
South Delhi Municipal Corporation
New Delhi Municipal Council
Geospatial Delhi Limited
Delhi Metro Rail Corporation
Delhi Urban Shelter Improvement Board
BSES Rajdhani Power Limited
BSES Yamuna Power Limited
RWAs and Area Councillors

Study Guide

Sonali Bhagwati

Consultants

Divya Menon Kirti Kawale Priyadarshani Ghosh Riti Samanta Suvarna. A. Jain

स्वयमेव जयते


DISCLAIMER

This report is for academic purposes only and has been prepared on the basis of information gathered from various sources, in cases without any independent verification. The report can be adopted and utilized by any Government Authority/Local Body in the Country and is provided free of cost. The report is not meant to derive any kind of gain, monetary or otherwise. Though all efforts have been made to ensure the accuracy of the information in this report, the same should not be construed as a statement of law or used for any legal purposes. Delhi Urban Art Commission (DUAC) accepts no responsibility in relation to the accuracy, completeness, usefulness or otherwise, of the information contained in the publication. Stakeholders are advised to verify/check any information with the relevant Government Department(s) and/or other source(s), and to obtain any appropriate advice before acting on the information provided in the report.

While adequate measures have been taken to acknowledge the source of the information used in the report, the nature of the process and the diverse sources from which information is collected makes it difficult for the Commission to ascertain whether each piece of information/ data impinges upon any third party intellectual property rights. DUAC shall consequently not be responsible for any inadvertent and / or bonafide omission of acknowledgement of source of information.

In no event will the DUAC be liable for any expense, loss or damage including, without limitation, indirect or consequential loss or damage, or any expense, loss or damage whatsoever arising out of any person/ stakeholder using or implementing or relying on any information in this report.

Preface



The city of Delhi, capital of this vast land of diversities, is a city laden with layers of history, a place where civilizations have lived, prospered and perished over centuries. The modern city today, built over and around a rich tapestry of heritage, presents an opportunity at every turn, to allow for co-existence of the past, present and the future. In order to understand this multidimensional urban spectrum and attempt to plan the future, various city level studies have been initiated by the DUAC. I hope that these studies will help the planners of modern day Delhi to carefully articulate urban space, structure, form and environment and sensitively address future requirements.

I convey my thanks to all the Consultants and Members of the Commission who have tirelessly worked on this research project to bring out this document. I also take this opportunity to place on record my sincere appreciation of the efforts of Secretary and other staff of DUAC for providing the necessary administrative support to make this happen.

I fondly hope that the authorities of the local, state and national government take these studies seriously and implement, in right earnest, the suggestions given herein.

December, 2020



Contents

1	Heritage of Delhi	12	6		
-	1.1 Inventory of Protected and Notified Heritage Structures of Delhi		6	Framework for documentation of Listed	
	1.2 Methodology	13 16		Heritage Buildings/ Precincts:	41
	1.2 memouology	10			
2			/	Recommendations	44
<u>ک</u>	Definitions	17			
	2.1 Ancient Monuments	17			
	2.2 Archaeological Site and Remains	17	_		
	2.3 Heritage Building	17	8	Conclusions	50
	2.4 Heritage Precincts	17	-		
	2.5 Heritage Zone	17			
	2.6 Archaeological Park	17	9	Λ	50
	2.7 Definitions by UNESCO	18	3	Annexure	52
			-	9.1 Notified Monuments: ASI heritage list	52
3	Concerned Agencies Involved	19		9.2 MCD Notified Heritage List	59
•	3.1 Owner	20		9.3 NDMC Notified Heritage List	78
	3.2 Advisor	22		9.4 The Ancient Monuments and Archaeological Sites and	
	3.3 Maintenance	26		Remains Act, 1958 (24 of 1958) as amended by The Ancient Monuments	
	3.4 Policy Initiators	28		and Archaeological Sites and Remains (Amendment and Validation) Act,	
	3.5 Others (Individuals/Organizations)	29		2010(10 of 2010)	81
			-	9.5 The Delhi Ancient and Historical Monuments and	
4	Legal Framework	30		Archaeological Sites and Remains Act, 2004	86
Т		30			105
			_	9.7 Extracts from "Master Plan for Delhi—2021"	112
E			_	9.8 Extracts from Delhi Urban Art Commission Act	114
5	Inventories	32		9.9 Extracts from Wakf Act of 1995	115
	5.1 Organization	32		9.10 The Cantonments Act 2006	116
	5.1.1 Archaeological Survey of India (ASI)	33		9.11 The Ancient Monuments and Archaeological Sites and	
	5.1.2 Municipal Corporation of Delhi (MCD)	35		Remains (Amendment) Bill, 2017	118
	5.1.3 New Delhi Municipal Council (NMCD)	37			
	5.1.4 Indian National Trust for Art and Cultural Heritage (INTACH)	38		References	119
	5.2 Development Plans	39			
	5.2.1 Master Plan of Delhi -2021	39			
	5.2.2 Zonal Development Plan	40			
	5.2.3 Sub Zonal Plan/Local Area Plan	40			
			-		

IX

Acronyms

AAI	Airport Authority of India
ASI	Archaeological Survey of India
DAD	Delhi Archaeological Department
DFS	Delhi Fire Services
DMRC	Delhi Metro Rail Corporation
DUAC	Delhi Urban Art Commission
GSDL	Geospatial Delhi Limited
НСС	The Heritage Conservation Committee
INTACH	Indian National Trust for Art and Cultural Heritage
LAP	Local Area Plans
MCD	Municipal Corporation of Delhi
MoEF	Ministry of Environment, Forest and Climate Change
NDMC	New Delhi Municipal Council
NMA	National Monument Authority
UBBL	Unified Building Byelaws
ZDP	Zonal Development Plan

Introduction

In case of Delhi, various organizations are involved in conservation and protection and notification of heritage monuments. There are separate notified heritage list provided by organizations such as Archaeological Survey of India (ASI) Delhi Circle, Municipal Corporation of Delhi (MCD) and New Delhi Municipal Council (NDMC). Organizations like Shahjahanabad Redevelopment Corporation, Wakf Board (owner in historically significant areas like Shahjahanabad) and Delhi development Authority (DDA) and Cantonment board also are responsible for the upkeep of the heritage monuments but do not provide map of notified heritage. The historical artefacts are broadly categorized in Unified Building Bye-laws for Delhi, 2016 as; buildings, artefacts, structures, areas and precincts of historic, aesthetic, architectural, cultural or environmental significance (heritage buildings and heritage precincts), natural feature areas of environmental significance or site of sce-

nic beauty.

For many of the notified monuments the maps or the precinct layout have undergone change or simply do not exist. Also a comprehensive listing of the notified heritage in mapped form is unavailable. In relation to this, Delhi Urnban art Commission and Heritage Conservation Committee in 2016, initiated a project for mapping entire notified heritage on a map of Delhi. The base information was referred from INTACH's publication, INTACH – Delhi the Built Heritage – A listing (Volume I and Volume 2), Google earth map for noting the GPS Coordinates and the map was availed from Geospatial Delhi Limited (GSDL) for mapping purpose. The mapping includes notified heritage monuments by ASI, Delhi circle (174), Municipal Corporation of Delhi (767, till June 2016) and New Delhi Municipal Council (|4|).

Thus, the Comprehensive Heritage Map for the city of Delhi identifies the notified heritage on the map of Delhi. It is an attempt to take further the projects of conservation in sync with the development around the monuments and precincts. It would help in guiding the policies and guidelines for notified heritage as per the identified grade in the building bye-laws.

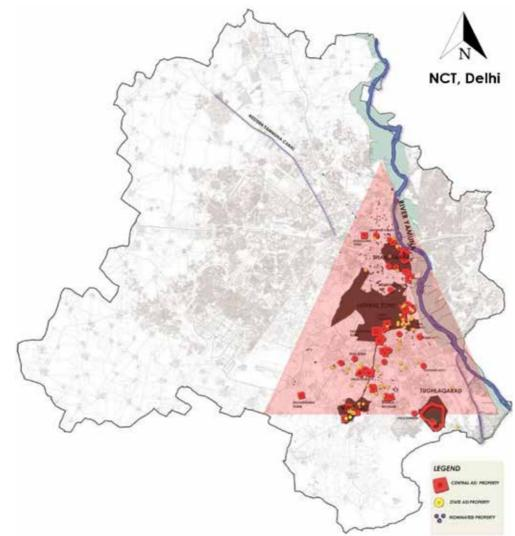
1. Heritage of Delhi

The 'Delhi triangle', a 155-square kilometer area formed by a spur of the Aravalli Hills and the River Yamuna, has been the pre-eminent urban centre of North India (historians refer to at least eight capital cites of Delhi during the last millennium).

The Mughal Empire (1526-1857) was the last of the pre-modern Indian empires. Delhi city has many layers of history. Only a portion of the surviving monuments are protected or regulated by official agencies.

The authorities charged with the identification of historical monuments, heritage buildings/precincts and regulating their upkeep including their protection are:

- Archaeological Survey of India (ASI),
- Municipal Corporation of Delhi (MCD),
- New Delhi Municipal Council (NDMC), ٠
- NMA (National Monuments Authority), and
- The Heritage Conservation Committee (HCC)
- The MCD has notified over 767 monuments and heritage buildings till June 2016. In addition to this, a supplementary list of 551 heritage sites in Shahjahanabad was notified under section 7.26 of Delhi Building Byelaws for Conservation and Protection on 29th July, 2016. (as per the notification by Urban Development Department, Govt, of NCT Delhi)
- The NDMC has notified over 141 monuments and heritage buildings.
- The ASI has notified 174 monuments, which are included in the above.



1.1 Inventory of Protected and Notified and Heritage Structures of Delhi

As per the Unified Building-Byelaws 2016, clause 2.18.2.1, a building plan requires approval/NOC from agencies outside the local bodies such as ASI/NMA, DFS, AAI, MoEF & CC, DUAC, HCC, DMRC. For this purpose all such external agencies shall prepare maps with information on the specified area where their approval/ NOC is required. In addition to this, these agencies shall place these maps on their website and also on the websites of local bodies directly or through a link.

Heritage Conservation Committee constituted by the government in terms of Clause 23.16 of Public Notice dated 19th February, 2004 relating to amendment of Building Byelaws, 1983, is mandated with the scrutiny of the Heritage proposals received, following the restrictions on development/re-development/ repairs etc. The submission of proposals are to be accompanied with drawings required for the categories mentioned as Grade-I, Grade -II and Grade-III buildings as per the guidelines for the submission of proposals of Heritage Conservation Committee.

The preparation of this inventory is based on the separate notified list of heritage buildings and precincts, by organizations such as ASI, MCD and NDMC. For these notified heritage buildings and precincts, there is no comprehensive document or map showing locations and extents.

Need for the Project:

A definitive map is unavailable for the listed structures. To address this lacuna, the Delhi Urban Art Commission (DUAC) has taken the initiative to identify various protected and notified heritage elements such as buildings, structures, areas and precincts of historic, aesthetic, architectural, cultural or environmental significant (heritage buildings and heritage precincts), natural feature areas of environmental significance or sites of scenic beauty on an updated Geo-Spatial Delhi Limited (GSDL) map. This map may be updated from time to time and a detailed inventory of the information about the grade, ownership etc. may be made as a base for the future study.

Aim:

- 1. Preparation of current updated map (2016) identifying all protected monuments and notified heritage buildings/precincts.
- 2. This map may be updated regularly from time and increasing the scope and extents of the heritage as specified in the Unified Building - Byelaws 2016.

As per Annexure II of Unified Building-Byelaws for Delhi, 2016 (Pg. 130) the conservation of heritage shall include;

- buildings,
- artifacts.
- structures.
- areas and precincts of historic, aesthetic, architectural, cultural or environmental significant (heritage buildings and heritage precincts),
- natural feature areas of environmental significance or
- sites of scenic beauty

Source: (Pg. 21, Unified Building Bye Laws for Delhi 2016)

The regulation applies to heritage sites which shall include those buildings, artifacts, structures, streets, areas and precincts of historic, architectural, aesthetic, cultural or environmental significance or of scenic beauty including but not restricted to, sacred groves, hills, hillocks, water bodies (and the areas adjoining the same), open areas, wooded areas, points, walks, rides, bridle paths (hereinafter referred to as 'listed natural feature areas') which shall be listed in notification(s) to be issued by Government/identified in MPD.

Source: (Pg. 21, Unified Building Bye Laws for Delhi 2016)

Most of the heritage identified and notified till now is the built heritage, while the other identified typologies in the Unified Building-Byelaws do not form part of heritage listing and notification. Hence work needs to be done in these areas to have a holistic conservation of built as well as natural environment.

Overview:

The notified heritage lists by each of the concerned organizations such as ASI, MCD and NDMC do not validate the actual precincts for many heritage sites. For example, the ASI list of monuments, mention the monument name but does not show the extent of the monument or the precinct.



Sr No.	Name of Monuments/ Sites	Location
146.	The Tomb	Wazirabad
147.	The mosque	Wazirabad
148.	Neighbouring Bridge	Wazirabad

Map Showing Heritage structures such as Tombs, Mosques and Neighbouring Bridges.



Sr No.	Name of Monuments/ Sites	Location
47.	Tomb of Ghiasuddin Khan	Tughlaqabad.
4 .	Tomb of Ghiyasuddin Tughlaqabad. walls and bastions, gates and cause way including the tomb of Dad Khan	Tughlaqabad.
144.	Walls, gateways bastions and internal buildings of both inner and outer citadels of Tughlaqabad fort	Tughlaqabad.

Map Showing Heritage Precincts ot Tughlaqabad Fort

Building and precinct level plans are significant in identifying the extents of the Heritage monuments, which would delineate the area for further interventions.

Legal Framework:

For the purpose of protection, preservation and conservation, different acts and legal documents are referred which are as follows:

- The Ancient Monuments and Archaeological Sites and Remains Act, 1958 (24 of 1958) as amended by the Ancient Monuments and Archaeological Sites and Remains (Amendment and Validation) Act, 2010(10 of 2010)
- The Delhi Ancient and Historical Monuments and Archaeological Sites and Remains Act, 2004
- Master Plan For Delhi 2021
- The Unified Building Bye Laws for Delhi 2016
- DUAC Act
- Waqf Act 1995
- The Cantonments Act, 2006 (CHAPTER IV DUTIES AND DISCRETIONARY FUNCTIONS OF BOARDS clause 64, XVII conservation and maintenance of ancient and historical monuments, archaeological sites and remains or place of public importance in the cantonment)

Documents:

All the documents for the notified lists are referred:

Listed Monuments: ASI List

Listed Heritage Buildings/ Precincts: MCD Heritage List (2010) Listed Heritage Buildings/ Precincts: NDMC Heritage List (2009) Listed Heritage Buildings/ Precincts: MCD Heritage List (2016) (not included in this inventory)

Maps prepared and inventories compiled by DUAC include:

A. Comprehensive Heritage Maps of Notified Buildings/ Precincts:

- Map 1: Comprehensive Heritage Map of Notified Buildings/ Precincts
- Map 2A: Comprehensive Heritage Map of Notified Buildings/ Precincts North Delhi AI ND
- Map 3: Comprehensive Heritage Map of Notified Buildings/ Precincts Central Delhi
- Map 4: Comprehensive Heritage Map of Notified Buildings/ Precincts South Delhi
- Map 4A: Comprehensive Heritage Map of Notified Buildings/ Precincts South Delhi

B. Comprehensive Heritage Maps of Buildings/ Precincts identified by INTACH

- Map 1: Comprehensive Map Of Heritage Buildings/Precincts Identified by INTACH
- Map 2: Comprehensive Map of Heritage Buildings/ Precincts Identified by INTACH North Delhi -ND(I)
- Map 2A: Comprehensive Map of Heritage Buildings/ Precincts Identified by INTACH North Delhi A I -ND(I)AI
- Map 3: Comprehensive Map of Heritage Buildings/ Precincts Identified by INTACH Central Delhi -CD(I)
- Map 4: Comprehensive Map of Heritage Buildings/ Precincts Identified by INTACH -South Delhi SD(I)
- MAP 4A: Comprehensive Map of Heritage Buildings/ Precincts Identified by INTACH -South Delhi AI -SD(I)AI

• Map 2: Comprehensive Heritage Map of Notified Buildings/ Precincts - North Delhi - ND

HERITAGE MASTER PLAN COMPREHENSIVE

1.2 Methodology

PHASE 1

Collection of Inventories

Inventories prepared by various organizations were collected for compilation

- ASI
- MCD (notified on 25th February, 2010) and MCD supplementary list (notified on 26th July 2016)
- NDMC (notified on 1st October, 2009)

A. Mapping a Comprehensive Inventory (PHASE 1)

Detailing on maps (refer Section 2) was limited because:

- The DDA's Zonal Development Plans are available, but the Local Area Plans have not yet been notified.
- Maps were prepared based on information provided by GSDL. For some parts of Delhi, the heritage buildings/precincts are identified up to the building/ precinct level. These are as follows:
- Shahjahanabad and part of Civil lines
- Lutyens Bungalow Zone in NDMC area
- Part of Zone F. South Delhi
- Tughlaqabad Area.

For other areas the level of detail is missing.

B. Compilation

The comprehensive map would locate all the notified monuments by all the organizations, viz; ASI, MCD and NDMC. The inventory includes the location of the monument on the google map, the nomenclature of the monument as per the respective lists. It includes the precinct layout and building layout of the heritage monuments as well as the maintenance and the remarks for the conservation of the monuments and precincts.

PHASE 2

- Evaluating existing policies given by different perspective plans and policy documents
- Framing guidelines based on UBBL

Note: Evaluation of existing polices given by different perspective plans and policy documents and framing of guidelines based on UBBL is not covered in this report.

2. Definitions

2.1 Ancient Monument:

Any structure, erection or monument, or any tumulus or place of interment, or any cave, rocksculpture, inscription or monolith which is of historical, archaeological or artistic interest and which has been in existence for not less than 100 years and includes -

- remains of an ancient monument,
- the site of an ancient monument.
- such portion of land adjoining the site of an ancient monument as may be required for fencing or covering in or otherwise preserving such monument, and
- the means of access to, and convenient inspection of, an ancient monument.

2.2 Archaeological Site and Remains:

Any area which contains or is reasonably believed to contain ruins or relics of historical or archaeological importance which have been in existence for not less than one hundred years, and includes -• such portion of land adjoining the area as may be required for fencing or covering in or otherwise pre-

- serving it, and
- the means of access to, and convenient inspection of the area. Source: (http://asi.nic.in/asi_monuments.asp, The Ancient Monuments and Archaeological Sites and Remains Act, 1958)

2.3 Heritage Building:

Means and includes any building of one or more premises or any part thereof and/or structure and/ or artifact which requires conservation and/or preservation for historical and/or environmental and/or architectural and/or artisanary and/or aesthetic and/or cultural and /or environmental and /or ecological purpose and includes such portion of land adjoining such building or part thereof as may be required for fencing or covering or in any manner preserving the historical and/or architectural and/or aesthetic and/or cultural value of such building. Source: (Unified Building Bye Laws for Delhi 2016)

2.4 Heritage Precincts:

Means and includes any space that requires conservation and/or preservation for historical and/or architectural and/or aesthetic and/or cultural and/or environmental and/or ecological purpose. Such space may be enclosed by walls or other boundaries of a particular area or place or building or by an imaginary line drawn around it.

2.5 Heritage Zone:

Heritage Zone is an area, which has a significant concentration, linkage or continuity of buildings, structures, groups or complexes united historically or aesthetically by plan or physical development. Source: (Pg. 102. Master Plan for Delhi 2021)

2.6 Archaeological Park:

An area distinguishable by heritage resource and land related to such resources, which has the potential to become an interpretive and educational resource for the public in addition to the value as a tourist attraction.

Source: (http://asi.nic.in/asi_monuments.asp, The Ancient Monuments and Archaeological Sites and Remains Act, 1958)

Source: (Unified Building Bye Laws for Delhi 2016)

Source: (Pg. 102, Master Plan for Delhi 2021)

2.7 Definitions by UNESCO:

The cultural and natural heritage are increasingly threatened not only by traditional causes of decay, but also by changing socio-economic conditions, which aggravate the situation with even more formidable phenomena of damage or destruction. The protection of this heritage at the national level often remains incomplete because of the scale of the resources which it requires and of the insufficient economic, scientific, and technological resources of the country where the property to be protected is situated.

Recalling that the Constitution of the Organization (UNESCO) provides that it will maintain, increase, and diffuse knowledge, by assuring the conservation and protection of the world's heritage, and recommending to the nations concerned the necessary international conventions.

Source: (http://whc.unesco.org/en/conventiontext/)

The Operational Guidelines for the Implementation of the World Heritage Convention, United Nations Educational, Scientific and Cultural Organisation (UNESCO), defines the Natural and Cultural heritage as follows:

Cultural Heritage

Monuments: architectural works, works of monumental sculpture and painting, elements or structures of an archaeological nature, inscriptions, cave dwellings and combinations of features, which are of Outstanding Universal Value from the point of view of history, art or science;

Groups of buildings: groups of separate or connected buildings which, because of their architecture, their homogeneity or their place in the landscape, are of Outstanding Universal Value from the point of view of history, art or science;

Sites: works of man or the combined works of nature and man, and areas including archaeological sites which are of Outstanding Universal Value from the historical, aesthetic, ethnological or anthropological point of view (Article 1).

Natural Heritage

The World Heritage Convention defines natural heritage as:

natural features consisting of physical and biological formations or groups of such formations, which are of Outstanding Universal Value from the aesthetic or scientific point of view;

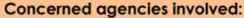
- geological and physiographical formations and precisely delineated areas which constitute the habitat of threatened species of animals and plants of Outstanding Universal Value from the point of view of science or conservation;
- natural sites or precisely delineated natural areas of Outstanding Universal Value from the point of view of science, conservation or natural beauty (Article 2).

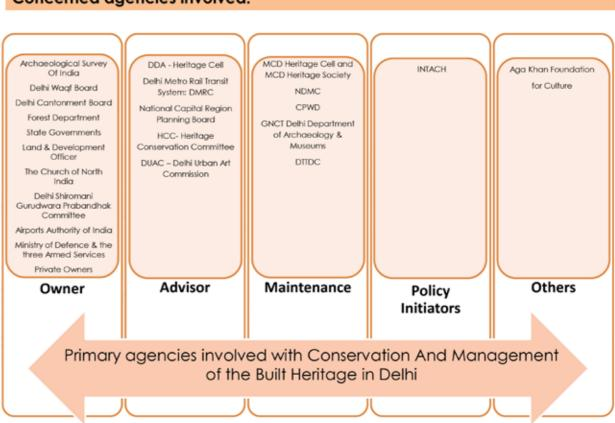
Source: (As defined in Operational Guidelines for the Implementation of the World Heritage Convention -Article 2)

3. Concerned Agencies Involved

There are many agencies working presently in Delhi for the conservation of these monuments. They have different functions based on their speciality. Based on information provided in "Handbook of Conservation of Heritage Buildings" CPWD and information available with DUAC, the agencies has been categorized under five major heads.

- Owner: They are owner of the listed monument/heritage building/ heritage precinct in terms of land and the built structure.
- Advisors: In most of the cases there are authorities who advise the body involved with conservation and management of the listed monument/heritage building/heritage precinct.
- Maintenance: Those involved with conservation and management of the listed monument/heritage building/ heritage precinct.
- Policy Initiators: These are the organizations who initiate policies for protection and maintenance, conservation of the listed monument/Heritage Building/ Heritage precinct for the actual site and buffer zone.
- Others: These who work in coordination with the ASI/MCD/NDMC for the listed monument/heritage building/ Heritage precinct other than the above mentioned. i.e. Aga Khan Development Network





Primary agencies involved with Conservation and Management of the Built Heritage in Delhi:

3.1. Owner

Sr.	Name of Agency &	Founded Under Act	Budget (approx.)	Responsibilities
No	Relevant Regula-			
	tory Framework			
1.	Archaeological Sur-	Founded in 1861	ASI's, Delhi circle has	Designation & protection of
	vey Of India (ASI)	Ancient Monuments,	an annual budget of	151+4 monuments, archaeo-
	– Delhi Circle	Archaeological Sites	about Rs 9-10 crore	logical sites and remains
		and Remains Act, 1959	for conservation,	of National significance,
		1959 notification issued	maintenance and	(reduced from 175/163 des-
		in 1997 under Rule 32	upkeep	ignated in the original list) as
		of the Ancient Monu-		well as the management of
		ments, Archaeologi-		designated World Heritage
		cal Sites and Remains		Sites.
		Rules, 1959 UNESCO		The ASI also coordinates
		World Heritage Con-		with local governments to
		vention		prohibit, restrict and regulate
				development in the areas
				(100+200m buffer zones)
				demarcated around the
				protected area of each na-
				tional monument.Two major
				heritage sites, the Qutub
				Complex and Humayun's
				Tomb Complex have been
				designated as World Heri-
				tage Sites by UNESCO.
2.	Delhi Waqf Board	Founded in 1954		The Wakf Board is a ma-
		Established under		jor property owner in the
		the Waqf Act, 1954, is		historically significant areas
		governed by the more		such as Shahjahanabad and
		comprehensive 1995		various villages. In Delhi, the
		Waqf Act.		Wakf properties included
				774 mosques, 19 Idgahs, 246
				Dargahs, tombs and Khan-
				quahs, Karbala, extensive
				historic graveyards associated
				with large open, green areas,
				and numerous commercial
				and residential properties
				with some commercial

3.	Delhi Cantonment	
	Board	
4.	Forest Department	
5.	State Governments	

properties rented out for
generating revenue (totalling
approx.1900 properties deter-
mined through a careful resurvey
process according to the legal
counsel for the Waqf Board).
DCB regulates development in
the Cantonment Area, an area of
42.97 sq.kms. Located between
the airport and the NDMC area,
within which features such as
the Cantonment, low density
bungalow layout with extensive
gardens, heritage buildings associ-
ated with the Armed Forces, and
components such as Gopinath
Bazaar and St. Martins Garrison
church are considered to be of
significance.The Cantonment
Area has been proposed as a
Conservation Area by INTACH
in the 2000 List.
Responsible for the ridge forest
associated with the extension of
the Aravalli Hills known as the
Ridge, within which are located
significant historic resources of
Delhi 6200 Ha of the Southern
Ridge, 626 Ha of the South-
central ridge where Mehrauli is
located, 864 ha. Of the Central
or New Delhi ridge within which
historic Shikargahs, gardens
and bunds are located and the
87ha. of the Northern or Old
Delhi Ridge associated with Delhi
university, Civil Lines and numer-
ous heritage resources from the
Tughlaq and later British period.
Assigned land by the Central
Government for their offices and
guest houses with historic

		properties such as Travan-
		core House, Kashmir House
		etc.
6.	Land & Development	Landuse control through the
	Officer	exercise of the leasor's right
7.	The Church of North	Responsible for the upkeep
	India	and maintenance of nu-
		merous significant historic
		properties, primarily including
		important church complexes,
		gardens and historic educa-
		tional institutions and schools
		which have been identified
		in the INTACH 2000 Listing
		of Delhi.
8.	Delhi Shiromani Gu-	The SGPC is responsible for
	rudwara Prabandhak	the maintenance and upkeep
	Committe	of the historic Bangla Sahib
		Gurudwara Complex on
		Ashoka Road and the Rak-
		abganj Gurudwara Complex
		on Rakabganj Road– Church
		Road.
9.	Airports Authority	Safdarjang Aerodrome area
	of India	
10.	Ministry of Defence	Major owners of land and
	& the three Armed	responsible for the areas cur-
	Services	rently occupied by barracks
		such as 'Princess Park' etc.
		Source: (Handbook of Conservation of Heritage Buildings , July 2017)

sor

Sr.	Name of Agency &	Founded Under Act	Budget (approx.)	Responsibilities
No	Relevant Regulatory			
	Framework			
1.	DDA - Heritage Cell	Delhi Urban Heritage		Preparation of Master Plans,
		Foundation notified in		Zonal & Sub-Zonal Plans
		1999 under a sub-sec-		which take heritage conser-
		tion of the DDA Act		vation into account.
				Draft MPD-2021 contains a
				conservation strategy that
				identifies six key Heritage
				Zones and three Archaeo-
				logical Parks and also stipu-

C

2.	Delhi Metro Rail	
	Transit System:	
	DMRC	
3.	National Capital	
	Region Planning	
	Board	
	The Draft Regional	

lates that while preparing layout
plans, 170 (sic) ASI protected
monuments as well as heritage
buildings listed by the GNCTD
Department of Archaeology,
MCD and NDMC 'should be
suitably incorporated'.
In case of major monuments it
is necessary that surrounding
areas should be identified in the
layout/detail plan, and should
have building controls in relation
to height, material and 'spread'
of the monuments. Suggests that
with the aim of framing policies
and strategies for conservation,
appropriate action plans and
'Special Development Plans' may
be prepared by all the agencies
concerned with the protection
of Delhi's built heritage such as
the ASI, GNCTD Department
of Archaeology, MCD, NDMC,
Cantonment Board and DDA.
The DDA has formulated and
financed the implementation of
proposals for designated heritage
resources with the assistance of
INTACH and other organizations
(MCD, DJB, DTTDC).
Likely impact on both the unex-
cavated archaeological heritage
and significant heritage sites in
South Delhi. Final route decided
in consultation with the ASI
Also likely to provide improved
access to certain heritage sites,
beneficial for viability of certain
cultural tourism circuits.
Special emphasis on integrated
tourism development and heri-
tage conservation and manage-
ment in the region. Proposes to

	Plan 2021 for the		employ the instrument of the			
	National Capital		Town & Country Planning Legis-	6.	Shahjahanabad	Company limited by
	Region prepared by		lation to protect the area around		Redevelopment	shares not for profit
	the NCR Planning		identified heritage resources.		Corporation	under section 25 of
	Board					the Companies Act,
4.	Heritage Conserva-	Established by an	HCC to be consulted by the			1956
	tion Committee	order of the High	Commissioner, MCD; Vice-Chair-			
		court to ensure	man, DDA; Chairman, NDMC			
		implementation of	before granting permission for			
		clause 23.16 of the	any development, redevelopment,			
		Unified Building	engineering operations, additions,			
		Byelaws. (Clause	alterations, repairs, renovations,			
		7.26 of the Unified	demolition of any listed building,			
		Building Bye Laws for Delhi 2016)	listed precincts or listed natural			
		for Defini 2016)	areas.			
5.	DUAC - Delhi Urban	Set up by an Act of	Advises the Central Govern-			
	Art Commission	Parliament in 1973	ment in the matter of preserving,			
			developing and maintaining the			
			aesthetic quality of urban and en-			
			vironmental design within Delhi.			
			Guides the local body in respect			
			of any project of building			
			operations or engineering opera-			
			tions or any development			
			proposal which effects or is			
			likely to affect the skyline or the			
			aesthetic quality of surroundings			
			or any public amenity provided			
			therein. The Commission is also			
			entrusted with the responsibility			
			of conservation, preservation and			
			beautification of monumental			
			buidlings, public parks and public			
			gardens etc. as stipulated in Sec-			
			tion II(e) of the DUAC Act,			
			1973 (Annexure-XI). In accor-			
			dance with this while examining			
			proposals referred to the Com-			
			mission for scrutiny, the Com-			
			mission ensures that the heritage			
			aspects if it forms a part of the			
			proposal in the proposal are ad-			
			equately taken care off by the			

	z
project proponent.	LA
Promotes conservation of built	а В В В В В В В В В В В В В В В В В В В
and natural heritage in the Na-	ЦЦ Ц
tional Capital Territory of Delhi.	AS
Conservation of the civic and	Z
urban heritage would include	н U
architecturally significant and ar-	IA(
tisan works, historical landmarks	RI'
and living monuments having	H
socio-cultural value not with the	щ
motive of profit. Improve civic	SIV
services such as water supply,	N
sewerage, electricity supply and	COMPREHENSIVE HERITAGE MASTER PLAI
public transport in NCT of Delhi	RE
and for this purpose to raise	MH
or arrange funding from, and/	S S
or otherwise capitalize as far	
as possible, sources such as the	
Jawaharlal Nehru National Urban	
Renewal Mission (JNNURM)	
or similar schemes as may be	
introduced from time to time.	
Formulate development plans/	
programmes and redevelopment	
plans/programmes and imple-	
ment such plans/programmes	
or assist in their implementation	
through public private partner-	
ship or other frameworks, for	
built and natural heritage, histori-	
cal landmarks, living monuments	
and associated services provi-	
sions in NCT of Delhi and the	
surrounding areas and to invite	
and appoint experts, academi-	
cians and consultants in any field	
required for the effective imple-	
mentation of various policies,	
programmes and plans as may be	
required from time to time.	
	J

Source: (Handbook of Conservation of Heritage Buildings , July 2017)

3.3.	Maintenance			
r.	Name of Agency &	Founded Under Act	Budget (approx.)	Responsibilities
ło	Relevant Regulatory Framework			
	MCD	Delhi Urban Heri-		Almost 75% of the built heritage
L .	MCD MCD Heritage Cell	tage Foundation		listed by INTACH in 2000 is
	, s	notified in 1999		situated in the Municipal Corpo-
	Society	under a sub-section		ration of Delhi area (which con-
		of the DDA Act		stitutes an urban area of 599.6
				kms and rural area of 797.70
				sq. kms subdivided into different
				zones) It includes the Walled City
				of Shahjahanabad and exten-
				sions, a number of historic urban
				and rural villages as well as
				historic buildings and complexes.
				The Municipal Commissioner is
				Chairman of the MCD Heritage
				Society, heritage advisory board
				has been appointed, including the
				ChiefTown Planner and conser-
				vation experts for the heritage
				programme which is to be taken
				up for the Walled City area.
				List of heritage resources un-
				der the purview of the MCD
				compiled with the assistance of
				INTACH Delhi Chapter & Wil-
				son's survey drawings of Shahja-
				hanabad being updated to have
				an accurate base for formulation
				of recommendations for the con-
				servation and revitalization of the
				Walled City. MCD, in association
				with the ASI, Delhi Circle, and the
				GNCTD Department of Archae-
				ology is demarcating the proper-
				ties located within the 100 (50m)
				m 'prohibited area' and the 200
				(100m) m 'regulated area' sur-
				rounding or contiguous with
	<u> </u>			


			73 lakhs is available	educational activities and bringing
			under Plan and	out departmental publications.
			Rs. 15 lakhs under	Only 20 of more than 1300
			Non-plan during	historical monuments of differ-
			the year 2008-09	ent periods identified in Delhi,
				at present protected by Dept. of
				Archaeology (Website) Manages
				Museums of Archaeology and
				Delhi City, and have undertaken
				restoration works on privately
				owned monuments and historic
				buildings. Coordinates with local
				authorities to prohibit, restrict
				and regulate development in the
				areas (50 + 100m buffer zones)
				demarcated around the protect-
				ed area of each state monument.
5.	DTTDC	Incorporated in		The DTTDC has sponsored and
		1979		undertaken proposals for tourism
				development in various heritage
				sites and urban villages in col-
				laboration with the ASI, INTACH,
				MCD & DDA, including conser-
				vation and restoration works in
				the Mehrauli Archaeological Park.

Source: (Handbook of Conservation of Heritage Buildings , July 2017)

Note: The Ancient Monuments and Archaeological Sites and Remains (Amendment) Bill, 2017 introduced in Lok Sabha and passed on 2nd Jan 2018 has been discussed in the Annexure.

3.4 Policy Initiators

Sr.	Name of Agency &	Founded Under Act	Budget (approx.)	Responsibilities
No	Relevant Regulatory			
	Framework			
1.	INTACH	Founded in 1984 as		Involved with identification and
	Nodal quasi autono-	a registered Society		conservation of heritage compo-
	mous NGO			nents not in the purview of the
				ASI and not formally protected
				by the Delhi Department of Ar-
				chaeology. INTACH has prepared
				a List of Heritage Buildings in
				Delhi, published in 2000, and,



3.5 Others (Individuals/Organizations)

Sr.	Name of Agency &	Founded Under Act	Budget (approx.)	Responsibilities
No	Relevant Regulatory			
	Framework			
1.	National Culture			The Aga Khan Foundation for
	Fund Aga Khan			Culture, as a part of the Aga
	Trust for Culture (in			Khan Development Network, is
	collaboration with			concerned with contemporary
	ASI)			design, social housing, commu-
				nity improvement and develop-
				ment, restoration, reuse and area
				conservation as well as landscape
				design and improvement of the
				environment.

while functioning as an active
pressure group, has also worked
on conservation and restoration
of many heritage resources in
the city, especially in the Meh-
rauli Archaeological Park and the
Walled City in coordination with
the DDA, MCD & DTTDC.

Source: (Handbook of Conservation of Heritage Buildings , July 2017)

Source: (Handbook of Conservation of Heritage Buildings , July 2017)

4. Legal Framework

For details on existing legislation, development regulations and heritage management policies refer to 9. Annexure of Report.

Definition and Basic Guidelines for Development Permissions: as per the grading system followed by NDMC and MCD for notified Heritage Buildings (pg. 133,134, Annexure II, Unified Building Bye-Law 2016) is as follows:

GRADE-I	GRADE-II	GRADE-III
A) Definition:		
Heritage Grade-I comprises	Heritage Grade-II (A&B) com-	Heritage Grade-III comprises
buildings and precincts of national	prises of buildings and precincts	building and precincts of impor-
or historic importance, em-	of regional or local importance	tance for townscape; that evoke
bodying excellence in architec-	possessing special architectural	architectural, aesthetic, or socio-
tural style, design, technology and	or aesthetic merit, or cultural or	logical interest through not as
material usage and/or aesthetics;	historical significance though of a	much as in Heritage Grade-II.
they may be associated with a	lower scale than Heritage Grade-I.	These contribute to determine
great historic event, personality,	They are local landmarks, which	the character of the locality and
movement or institution.They	contribute to the image and	can be representative of lifestyle
have been and are the prime	identity of the region.They may be	of a particular community or
landmarks of the region. All natu-	the work of master craftsmen or	region and may also be distin-
ral sites shall fall within Grade-I	may be models of proportion and	guished by setting , or special
	ornamentation or designed to suit	character of the façade and uni-
	a particular climate	formity of height, width and scale.
B) Objective:		
Heritage Grade-I richly deserves	Heritage Grade-II deserves intel-	Heritage Grade-II deserves
careful preservation.	ligent conservation	intelligent conservation (though
		on a lesser scale than Grade-II
		and special protection to unique
		features and attributes).
(C) Scope for Changes:		
No interventions be permitted	Grade-II(A) : Internal changes and	Internal changes and adaptive re-
either on exterior or interior of	adaptive re-use may by and large	use may by and large be allowed.
the heritage building or natural	be allowed but subject to strict	Changes include extensions and
features unless it is necessary in	scrutiny. Care would be taken to	additional buildings in the same
the interest of strengthening and	ensure the conservation of all spe-	plot or compound. However, any
prolonging the life of the build-	cial aspects for which it is included	changes should be such that they
ings/or precincts or any part or	in Heritage Grade-II.	are in harmony with and should
features thereof. For this purpose,		be such that they do not detract
absolutely essential and minimum	Grade-II (B) : In addition to the	from the existing heritage build-
changes would be allowed and	above, extension or additional	ing/ precinct.
they must be in conformity with	building in the same plot or com-	
the original.	pound could in certain circum-	Development permission for the
	stances, be allowed provided that	changes would be given on the

	the extension / additional building	advice of the Heritage Conserva
	is in harmony with (and does not	tion Committee
	detract from) the existing heritage	
	building(s) or precincts especially in	All development in areas sur-
	terms of height and facade.	rounding Heritage Grade-II shall
		be regulated and controlled,
		ensuring I that it does not mar
		the grandeur of, or view from
		Heritage Grade-III
(D) Procedure:		
Development permission for the	Development permission for the	
changes would be given on the	changes would be given on the	
advice of the Heritage Conserva-	advice of the Heritage Conserva-	
tion Committee.	tion Committee.	
E) Vistas / Surrounding Devel-		
opment :		
All development in areas sur-	All development in areas sur-	
rounding Heritage Grade-I shall	rounding Heritage Grade-II shall be	
be regulated and controlled,	regulated and controlled, ensuring	
ensuring that it does not mar	that it does not mar the grandeur	
the grandeur of, or view from	of, or view from Heritage Grade-II	
Heritage Grade-I.		

5. Inventories:

5.1. Organizations

Archaeological Survey of India (ASI)

The Archaeological Survey of India (ASI), under the Ministry of Culture, is the premier organization for the archaeological researches and protection of the cultural heritage of the nation.

- It has total 174 Monuments in ASI Delhi Circle
- The monuments are not graded.

Municipal Corporation of Delhi (MCD)

767 Heritage Sites Including heritage Buildings, heritage precincts and natural feature areas adopted from INTACH list.

- Grade I :82
- Grade II :535
- Grade III : 153

New Delhi Municipal Corporation (NDMC)

147 Heritage Sites including Heritage Buildings, Heritage Precincts and Natural Feature areas adopted from INTACH list.

- Grade I :52
- Grade II :70
- Grade III : 19 •

Indian National Trust for Art and Cultural Heritage (INTACH)

1170 Heritage Buildings included in the which have been graded under following:

- Archeological Value
- Architectural Value •
- Historical Value

5.1.1 Archeological Survey of India (ASI)

The Archaeological Survey of India (ASI), under the Ministry of Culture, is the premier organization for the archaeological researches and protection of the archaeological/architectural sites. Maintenance of ancient monuments and archaeological sites and remains of national importance is the prime concern of the ASI. Beside this, it regulates all archaeological activities in the country as per the provisions of the Ancient Monuments and Archaeological Sites and Remains Act, 1958 (refer 9. Annexure - 9.4 of the report). It also regulates Antiquities and Art Treasure Act, 1972.

For the maintenance of ancient monuments and archaeological sites and remains of

national importance, the entire country is divided into 24 Circles. The organization has a large work force of trained archaeologists, conservators, epigraphist, architects and scientists for conducting archaeological research projects through its Circles, Museums, Excavation Branches, Prehistory Branch, Epigraphy Branches, Science Branch, Horticulture Branch, Building Survey Project, Temple Survey Projects and Underwater Archaeology Wing.

- There are total **174 MONUMENTS** in the notified list of ASI within Delhi Circle.
- No definitive map is available showing the location and extent for these heritage monuments.
- Monuments which were not identified on GSDL Map in this exercise. The list is as follows:

S. No	ASI S. No	Name of Monuments / Sites	Location
	3.	Marble Tomb reputed to be that of Newab	Aliganj
		BahadurJawid Khan	
2	9.	Phool Chadar aquduct near Najafgarh Jhil	Chaukri Mubarakabad
		aquduct	
3	13.	Alipur Cemetery	Delhi-Alipur Camping group.
4	15.	Bara Khamba Cemetry	Imperial City
5	17.	Eremo Cementry	Kishanaganj Railway Stn.
6	20.	Enclosure containing the grave of Lt. Edwards	North Ridge near flag Staff tower,
		and others, murdered in 1857.	Civil Lines.
7	31.	Nicholson statue and its platform and the sur-	Outside Kashmeri Gate
		rounding gardens paths and enclosure wall.	
8	35.	Portion of City wall near which Brij Jahn Nich-	On the ridge , Delhi
		olson was mortally Wounded on 14th Sept. ,	
		1857.	
9	38.	Rajpur (Mutiny cemetery)	Old Rajpur Cantonment, North
			Distt.
10	39.	The remaining gateways of the old Magazira	The post office , Delhi
		with their adjoining buildings.	
	41.	Site of Siege battery Known as the Sammy	300 Yards East of mutiny memorial
		House Battery bearing the following Inscrip-	
		tions Battery , Sammy house, Major Remington	
		Tank, RA Commanding armament 89 pounds.	
		To command ground near Mori Bastion.	
12	42.	Site of siege Battery with inscription.	East of the Hospital in police Line

S. No	ASI S. No	Name of Monuments / Sites	Location
13	43.	Site of siege Battery with inscription.	Compound of Curzon House
4	44.	Site of siege Battery with inscription.	In the garden near south west
			entrance to Delhi Club Ground
15	46.	Tomb of Capt. Mac. Barnatt & others who fall	Kishan Ganj
		in an attack on Kishanganj.	
16	47.	Tomb of Ghiasuddin Khan,	Tughlaqabad
17	92.	Bara Khamba-285	Kherera village tombs between
			Hauz Khas, Qutab raod
18	102.	Inchla Wali Gunti	Village Mubarakpur, Kotla
19	110.	Unnamed Tomb	Mohammedpur village , 305
20	34.	Tomb with three domes near Rly.Station	Nizammudin
21	135.	Sikargah Kushak-II -327	Old Kushak Village
22	142.	Tomb of Mohammed Tughlaqabadshah	Badarpur Zail
23	143.	Walls of old city of Tughlaqabad.	Badarpur Zail
24	162.	Anceint Mosque	Palam
25	167.	Mazar of Sheikh Muhammad Ibrahim Zauq	ChindBagh, Kadam Sherif, Paha-
			rganj, Delhi
26	170.	Portion of the City Wall of Shahajanabad	Ansari Road

S. No	NDMC S.	Name of Monuments / Sites	Location
	No		
01	1/30	Mosque	Haily Rd. ad
02	1/45	Darya Khan Lohanfs Tomb	East Kidwai Nagar
03	1/46	Boh Bhatyari Ka Mahal	Link Road
04	II/7	Tomb	East of N. Stadium near Gate No.
			5
05	11/62	Majlis Khana and Campus	B. K. Dutt Colony
06	II/63	Bibi Ka Rauza and Campus	B. K. Dutt Colony
07	II/66	Gateway	Dargah Shahi Mardan, B.K. Dutt
			Colony
08	/ 6	Gateway	Entrance School Lodhi Road

S. No	MCD S.	Name of Monuments / Sites	Location
	No		
01	F/II/237	Unnamed	DDA Park, Mehrauli
02	F/II/238	Unknown Structure	DDA Park, Mehrauli
03	F/II/239	Building Unknown	DDA Park, Mehrauli

5.1.2 Municipal Corporation of Delhi (MCD)

- The Municipal Corporation of Delhi (MCD) as an autonomous body that governs 8 of the 11 Districts of Delhi.
- There are total 767 Heritage Sites including Heritage Buildings, Heritage Precincts and Natural Feature Areas, in the Notified List within the jurisdiction of Municipal Corporation of Delhi.
- There is no parity between MCD Zonal Maps and MCD heritage list. The Zones mentioned in MCD heritage list differ from the Zonal Map available on MCD site. For example, the heritage belongs to the notified list of Zone A- City and Sadar Bazar which is DDA planning zone; in MCD zonal map the same area belongs to two different zones. i.e. Walled City and Sadar Pahargunj.
- There is no definitive map available for these heritage monuments.

DDA Planning Zones

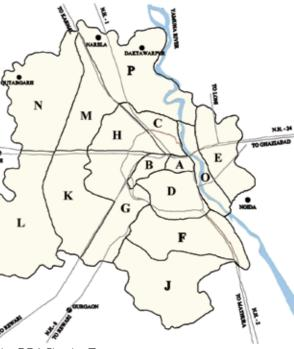
A - Old City	J - South Delhi II	
B - City Extension	K - South West Delhi	10 MOR
C - Civil Line	L - West Delhi III	BRAD
D - New Delhi	M - New West Delhi III	
E - Trans Yamuna	E - Trans Yamuna	
F - South Delhi	N - South Delhi	2
G - West Delhi	O - West Delhi	denter
H - North West Delhi	P - North Delhi	```

MCD Zones

North Delhi Municipal Corporation Walled City Karol Bagh Sadar Paharganj Civil Lines Narela Rohini

South Delhi Municipal Corporation (SDMC) Central Delhi South Delhi West Delhi Najafgarh EDMC

Shahdara South/ Shahdara North



Map showing DDA Planning Zones



MCD ZONE	Number of Heritage Buildings
ZONEA - CITY and SADAR BAZAAR	
Grade I	22
Grade II	143
Grade III	38
ZONE B- KAROL BAGH	
Grade I	
Grade II	12
Grade III	2
ZONE C	
Grade I	24
Grade II	58
Grade III	20
ZONE D- New Delhi	
Grade I	7
Grade II	53
Grade III	19
ZONE F	
Grade I	26
Grade II	239
Grade III	70
ZONE G	
Grade I	2
Grade II	24
Grade III	3
ZONE H	
Grade I	0
Grade II	3
Grade III	
Total Grade I Number of Heritage Buildings	82
Total Grade II Number of Heritage Buildings	532
Total Grade III Number of Heritage Buildings	153
TOTAL	767

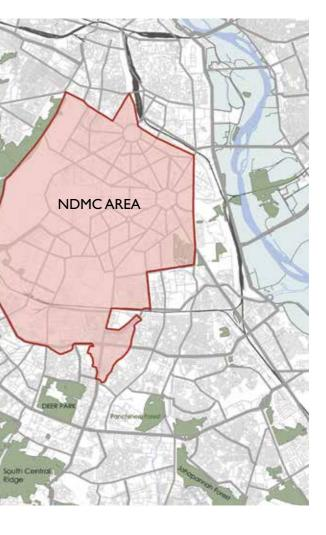
5.1.3 New Delhi Municipal Council (NDMC)

New Delhi Municipal Council (NDMC) is the municipal council of the city of Delhi, India, and the area under its administration is referred to as the NDMC area, covering 43.7 km2

- There are total 147 heritage sites including heritage buildings, heritage precincts and natural feature areas, in the notified list of NDMC.
- Definitive map is unavailable for these heritage monuments.
- Major number of notified heritage buildings, heritage precincts and natural feature areas, fall within the boundary of Lutyen's Bungalow Zone (LBZ) 2003.

NDMC	Number of Heritage Buildings
Grade I	52
Grade II	70
Grade III	19
TOTAL	141





5.1.4 Inventories prepared : Organizations other than HCC

Indian National Trust for Art and Cultural Heritage (INTACH)

INTACH Delhi Chapter since its inception in 1984 has been actively involved in a variety of activities and programmes to promote the cause of heritage conservation. The publication of **Delhi The Built** Heritage: A Listing, which is a comprehensive inventory of built heritage in Delhi is one of its first achievements of INTACH, Delhi Chapter.

Source: (http://www.intachdelhichapter.org/achievements.php)

Grading: All buildings included in this list have been graded under one or more of the following three heads:

Archeological Value :

Buildings built prior to 1803 (British Conquest) and some buildings of the late Mughal Period such as Zafar Mahal in Mehrauli which are valuable from historical, artistic, architectural, scientific and ethnological point of view; but which are of such nature that they cannot be of any alternate, contemporary use without serious loss/alteration to the character of the building.

Architectural Value :

Buildings built later than 1803 but prior to 1947 which, because of their architecture, their homogeneity, or their place in the landscape are of value from historical, artistic, architectural, social, scientific and ethnological point of view.

Historical Value:

Buildings which are of value due to their association with important people, events, beliefs or rituals.

All buildings are numbered/one wise based DDA zonal Maps.

Total 1170 No. of heritage buildings are published in two volumes of the book "Delhi The Built Heritage : A Listing" by INTACH, Delhi Chapter.

- Definitive boundary of heritage buildings in ٠ most of the cases is unavailable.
- Updated list is not published yet.
- There are total 38 buildings which have different grade value under different heads.

Delhi The Built Heritage: A Listing has been significant in mapping the heritage buildings and preparing a Comprehensive Map of Heritage Buildings/ Precincts identified by INTACH.

Grade	Number			
Archaeological Value A	230			
Archaeological Value B	310			
Archaeological Value C	216			
Architectural Value A	73			
Architectural Value B	233			
Architectural Value C	85			
Historical Value A	7			
Historical Value B	12			
Historical Value C	4			
Total	1170			

Development Plans 5.2

The planning system has hierarchy of development plans broadly mentioned in the figure below:



5.2.1 Master Plan of Delhi -2021

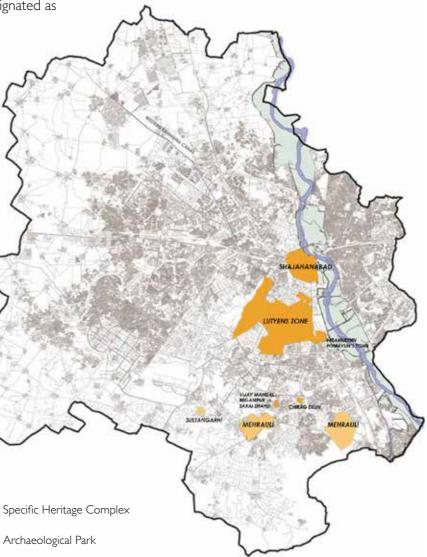
Conservation of built heritage is covered under the head "10.0 CONSERVATION OF BUILT HERITAGE" (Annexure 11). The master plan identified six heritage zones, three archaeological parks.

The following areas have been identified as Heritage Zones as indicated in the Zonal Plan:

- Specific heritage complex within Walled City of Delhi, Shahjahanabad.
- Specific heritage complex within Lutyens Bungalow Zone.
- Specific heritage complex within Nizamuddin and Humayun's Tomb Complex.
- Specific heritage complex within Mehrauli area.
- Specific heritage complex within Vijay Mandal Begumpur Sarai Shahji Lal Gumbad.
- Specific heritage complex within Chirag Delhi.

The following areas have been designated as Archaeological Parks:

- Mehrauli Archaeological Park.
- Tughlaquabad Archaeological Park.
- Sultan Garhi Archaeological Park.





5.2.2 Zonal Development Plan

Zonal Development Plan means a plan for one of the zones (divisions) of the National Capital Territory of Delhi containing detailed information regarding provision of social infrastructure, parks and open spaces, circulation system, etc.

Status: The NCTD has been divided in 15 Zones (Divisions) designated 'A' to 'P' (except Zone 'I') in the Master Plan 2021. The Zonal Plans of eleven zones for the perspective year 2001 have been approved and notified whereas the Zonal Plans for the zones 'N (North West Delhi-III)', 'K' (part) between Dwarka & Rohini, 'J' (South Delhi- II), L (West Delhi - III), O (River Yamuna), P- II (North Delhi) are at various stages of preparation and process. The boundaries of the zones 'O', 'P' and 'N' as given in the MPD-2001 has been modified and accordingly the areas have been computed approximately.

Zone	Name of Zone Area	Area in	Number of	Remarks on Zonal Development Plan
		(ha)	Heritage Sites in	
			MCD list	
Α	City	1159	203	Heritage monuments are identified but
				indicative only. No boundary of the build-
				ing is identified neither is the grade.
В	City Extn. (Karol Bagh)	2304	15	NIL
С	Civil Lines	3959	102	NIL
D	New Delhi	6855	79	NIL
E	Trans Yamuna	8797		NIL
F	South Delhi-I	11958	335	NIL
G	West Delhi-I	11865	29	NIL
Н	North West Delhi-I	5677	4	NIL
J	South Delhi-II	15178	NIL	NIL
К	K-I West Delhi-II	5782	NIL	NIL
	K-II Dwarka	6408		
L	West Delhi-III	22840	NIL	NIL
М	North West Delhi-II	5073	NIL	NIL
N	North West Delhi-III	13975	NIL	NIL
0	River Yamuna / River	8070	NIL	NIL
	Front			
Р	P-I Narela	9866	NIL	NIL
	P-II North Delhi	8534		

5.2.3 Sub Zonal Plan/ Local Area Plan:

No notified document is available at this level.

6. Framework for documentation of Listed Heritage Buildings/ **Precincts:**

DUAC is suggesting following framework for the documentation purpose of Listed Heritage Buildings/Precincts:

- I. Name: The exact name taken from notified List.
- 2. Location: Location as mentioned in notified list.
- 3. Nomenclature: It has been added for the mapping purpose. Where nomenclature itself explains the location (it belongs to MCD or NDMC area, Zones in case of MCD area) and the source of the name (from which list it has been taken from, i.e. ASI, MCD, NDMC) grade (it belongs to Grade I/II/III in the notified list)

For example:

- ASI/I = List name/Serial no: ASI/I: As ASI notified Monuments have no grading only the serial no from the list has been mentioned.
- F/MCD/II/47= Zone / List name/ Grade / Serial no: F/MCD/II/47: MCD list has 6 Zones, F stands for the Zone name, then the List name, MCD list has three grades so II stands for Grade II, and 47 stands for the number.
- NDMC/I/I= List name/ Grade / Serial no: NDMC/I/I: The Heritage building belongs to NDMC notified list, NDMC list also has three grades so I stands for Grade I, and I stands for the number.
- 4. Source: The List Name
- 5. Location map: Google Earth image has been used to show exact location of the listed monument/Heritage Building/ Heritage precinct.
- 6. Precinct layout: It is used for Site Location and identification of the listed monument/Heritage Building/ Heritage precinct prepared by HCC (refer Section 3of the report). Detail GSDL map has been used as the base.
- 7. Building Layout: Detail level building layout plan has been used wherever available.
- 8. Land ownership: Land ownership data has been provided under this head for the listed monument/ Heritage Building/ Heritage precinct.
- 9. Advisors: In most of the cases there are authorities who advised the concern body involved with Conservation and Management of the listed monument/Heritage Building/ Heritage precinct has been. Under this head that has been addressed (For detail refer to Point 4. Primary agencies involved with Conservation and Management of the Built Heritage in Delhi of the report).
- 10. Maintenance: In most of the cases there are authorities who are the concern body involved with Conservation and Management of the listed monument/Heritage Building/ Heritage precinct has been. Under this head that has been addressed (For detail refer to Point 4. Primary agencies involved with Conservation and Management of the Built Heritage in Delhi of the report).
- 11. Remarks: Remarks is given for any special comments from HCC after detailed study of the listed monument/Heritage Building/ Heritage precinct.
- 12. Future action: Proposed actions for the concerned listed monument/Heritage Building/ Heritage precinct as discussed during HCC meetings.

HERITAGE MASTER PLAN COMPREHENSIVE

An example of the chart is given below:

Documentation of Listed Monuments: ASI Heritage List

ASI HERITAGE	LIST												
NAME	LOCATION	GEO - COOR- DINATES	NOMENCLATURE	SOURCE	LOCATION MAP	PRECINCT LAYOUT	BUILDING LAYOUT	LAND OWNERSHIP	ADVISORS	REMARKS	INTACH REFERENCE	MAINTE- NANCE	FUTURE ACTION
Bastion, where a wall of Jahan pan- ah meets the wall of Rai Pithora fort. Adchini	Adchini	28°32′03.21"N 77°11′26.21"E	ASI/01	ASI Monu- ments list		ASI/2		ASI	ASI	l	Serial No. F195. Map No. ZF15. Photo No.		
Ramp and gate- way of Rai Pitho- ra's Fort	Adchini	28°32′11.99"N 77°10′53.84"E	ASI/02	ASI Monu- ments list		C.	ASI/1	ASI	ASI				
Marble Tomb re- puted to be that of Newab Bahadur- Jawid Khan	Aliganj		ASI/03	ASI Monu- ments list	Unknown	Unknown		ASI	ASI	Could not be found on map			
Lal Bangla		28°36′01.21"N 77°14′17.64"E	ASI/04	ASI Monu- ments list		NDMC/I/16 NDMC/I/28 ASI/04 NDMC/II	144	ASI	ASI		Serial No. D145. Map No. ZD13. Photo No. RN 34/28,29		
Khair-ul-Manzil		28°36′26.94"N 77°14′22.95"E	ASI/05	ASI Monu- ments list		ASI/40 NUMC/T26 ASI/07 ASI/05		ASI	ASI				
Kos Minar or Mughal Mile stone		28°36'08.70"N 77°14'43.50"E	ASI/06	ASI Monu- ments list		• AS/06	5	ASI	ASI		Serial No. F190. Map No. ZF14. Photo No. RN 34/28,29		
The Moti Gate of Shershah, Delhi		28°36′28.11"N 77°14′23.54"E	ASI/07	ASI Monu- ments list		ASI/40 NDMC/J/26 ASI/2 ASI/0 ASI/05	َ 26	ASI	ASI				
Begampuri Masjid	Begampur	28°32′21.21"N 77°12′23.23"E	ASI/08	ASI Monu- ments list		ASI/8		ASI	ASI		Serial No. F125. Map No. ZF11. Photo No. RN 30/20-27		

7. Recommendations

With multiple agencies and their individual lists, the preparation of a comprehensive map showing all the listed and notified heritage buildings, heritage precincts and listed natural features areas would help in preparation of heritage guidelines and policies to ensure the proper upkeep of the built-heritage. The idea also refurbishes the cognizance of lost heritage which would further help in taking appropriates action to save the heritage viz; buildings, artifacts, structures, areas and precincts of historic, aesthetic, architectural, cultural or environmental significant (heritage buildings and heritage sites, so that there is no further loss of heritage.

- The conservation of heritage sites as per Unified building bye-laws 2016, shall include buildings, artifacts, structures, areas and precincts of historic aesthetic, architectural, cultural or environmentally significant nature (heritage buildings and heritage precincts), natural feature areas of environmental significance or sites of scenic beauty.
- The notified lists till now only include the heritage buildings and precincts while it does not identify any natural features, environmentally significant areas or sites of scenic beauty.

1.0 Different levels of detailed maps (Zonal and local level), as mandated under the Master Plan. No Zonal Development Plan with information of existing heritage, (except for Zone A -Wall City of Shahjahanabad) with information regarding the same is available. There is no notified LAP (Local Area Plan) that covers heritage structures available for NCT, Delhi.

• A Master Plan is the long term perspective plan for guiding the sustainable planned development of the city. It lays down the planning guidelines, policies, development code and space requirements for various socio-economic activities supporting the city population during the plan period. It is also the basis for all infrastructure requirements. (Source: https://www.dda.org.in/planning/master_plans.htm)

While preparing the layout plans/schemes, Master Plan-2021 recommends to maintain and update a database. Apart from preparation of guidelines for development, redevelopment, additions alterations, repairs, renovations and reuse of the heritage buildings, it also suggests the listing of heritage buildings based on criteria

• In case of major monuments it is necessary that the surrounding area should be identified in the layout / detail plan, and should have building controls in relation to height, material and spread of the monuments. Hence it is of utmost importance to have the layout plans to carry out the conservation and preservation works. (Source: (Pg. 102-103 Master Plan Delhi- 2021)

- Whereas a Zonal Development Plan means a plan for one of the zones (divisions) of the National Capital Territory of Delhi containing detailed information regarding provision of social infrastructure, parks and open spaces, circulation system, etc. (Master Plan Delhi -2021, Pg. 194)
- With reference to Heritage, Zone-A (Walled City), mentions the building control regulations, urban design and development of open spaces, redevelopment of katras, conservation of monuments/ buildings within walled city by following control zones which have been identified. Recommendations for preparation of Urban Renewal Scheme in Walled City also forms part of the Zonal Plan. Although the zonal development plan identifies the heritage monuments, but these are indicative only. No boundary of the building is identified neither is the grade.

- As per the Master Plan -2021, Local Area Plan is a plan of a ward/ sub zone to be prepared and approved by concerned local body.
- For the local heritage to be preserved and conserved, the local area plans are significant in detail preparation of development plans and strategies and further carrying out the preservation. The inventory thus intends to have a comprehensive plan of all the notified monuments of Delhi (till date) in order to instigate further, the process of heritage conservation of local monuments.

I.I A map is needed to regulate and protect the monuments within Delhi. 1.2 This map will be used as base for further research. 1.3 Location maps of the built heritage were published by Delhi Chapter, INTACH listing of 2000, further updated lists are not available. 1.4 For a historically important city like Delhi, a definitive location map for heritage structures and precincts is not available.

- The various agencies have list of heritage sites including heritage buildings, heritage precincts and listed natural feature areas and they are:
- ASI (Delhi Circle) 174,
- MCD 767
- NDMC 141
- None of the above mentioned agencies have a definitive location map for the notified list of Heritage Buildings, Heritage Precincts and Listed Natural Features Areas. INTACH in its listing of heritage monuments/precincts, had published which were around 2000, further the updated lists are unavailable. A map with the surrounding areas would help in regulation, conservation and protection of the monuments and sites within Delhi.
- According to Unified Building- bye-laws 2016, an approval/NOC is required from external agencies such as Heritage Conservation Committee for building plans, thereafter which a concerned local body issues the building permit.
- As per Unified Building Bye-Laws 2016, clause 1.5 of Annexure-II, when a building or group of building or natural feature areas are listed it would automatically mean (unless otherwise indicated) that the entire property including its entire compound/plot boundary along with all the subsidiary structures and artifacts, etc. within the compound/plot boundary, etc. shall part of the list.
- Many of the notified heritage buildings, heritage precincts notified by ASI, MCD, NDMC, the notification system varies as per the agencies.
- For example: For the listing of Safdarjung Tomb, ASI lists the whole Safdarjung Tomb complex as one listed monument, while NDMC identifies each monument in the complex as different entity with respective nomenclature for each monument. The system of nomenclature varies with different agencies as per their respective jurisdiction.

With respect to heritage structures and precincts, a plan/map of structures and the precinct extents would be of significance in order to regulate the development in and around the area.

Source: (Pg. 21, Unified Building Bye-Laws, 2016)

Source: (Pg. 131, Unified Building Bye-Laws, 2016)

 MCD during its trifurcation had identified 1500 buildings, the count previous to that being 700-800. Among the 1500 heritage structures, about 900 were havelis but, that count was unofficial and, therefore re-listing was initiated. The Walled City has many Havelis and Heritage buildings, old structures of different eras which are spread out in various parts of the city.

Source: http://zeenews.india.com/news/delhi/mcd-working-on-upgrading-list-of-heritage-buildings-in-delhi_927655.html

- Further to the existing list of 767 Heritage/ Buildings/ Sites notified on 25.02.2010 under section 23.1 and 23.5 of the Delhi Building Byelaws 1983, a list of 554 heritage sites in the walled city of Shahjahanabad, compiled in December 2013, was recommended by INTACH, to be added to the original list of Heritage Sites and duly notified for Conservation and Protection.
- Meanwhile, the Urban Development Department notification dated 29th July, 2016, the Government of NCT of Delhi published the supplementary list of 551 Heritage Sites including Heritage Buildings, Heritage Precincts and Natural Feature Areas with 526 heritage sites falling in the Jurisdiction of North Delhi Municipal Corporation and 25 heritage sites falling in the jurisdiction of South Delhi Municipal Corporation. These heritage sites including buildings, precincts and natural feature areas form the part of the inventory.

Source: http://hccdelhi.org/site_content/attachments/heritage%20list.pdf

The local bodies should take-up supplementing the heritage list periodically in order to preserve and conserve the heritage of the city.

1.7 Heritage cells in Urban Local Bodies are inactive.

- Preparation of List of Heritage Sites including Heritage Buildings, Heritage Precincts and Listed Natural Features Areas is to be prepared and supplemented by the Commissioner MCD/Vice-Chairman DDA/ Chairman NDMC on the advice of Heritage Conservation Committee. The list may be supplemented from time to time by Government on receipt of proposal from the agency concerned or by Government suo moto provided that before the list supplemented, objections and suggestions from public be invited and duly considered by the Commissioner, MCD/Vice- Chairman DDA/ Chairman NDMC and/ or Government and/or Heritage Conservation Committee.
- As per the Heritage Conservation Committee's Conduct of Business Regulation 2004, the local bodies shall provide a detailed conservation report on the condition of all graded buildings duly modified falling within their jurisdiction. This report shall be updated annually. Updating shall be completed within two months of following financial year and submitted to the Committee by 30th June.
- In an effort to preserve Delhi's built-in heritage, the heritage cells in local bodies were set-up. The heri-٠ tage cells have failed to deliver due to financial constraints faced by the local bodies.

I.8 Unified Recommendations and Regulations relating to regulation and protection of heritage structures is not available.

1.9 Heritage Development and Controlled Regulations for listed Heritage Building /Precincts other than ASI Monuments Act has not been formulated.

National Monuments Authority (NMA)

- National Monuments Authority (NMA) under the Ministry of Culture, Government of India has been setup as per provisions of The Ancient Monuments and Archaeological Sites and Remains AMASR (Amendment and Validation) Act, 2010 which was enacted in March, 2010. The heritage development and control regulations are exclusively applicable to ancient monuments or archeological sites and remains of national importance.
- NMA protects and preserves the monuments and sites through management of the prohibited and regulated area around the centrally protected monuments. One amongst these responsibilities of NMA is also to consider grant of permissions to applicants for construction related activity in the prohibited and regulated area.
- The provisions underwent a change in 2010 following the Amendment to the AMASR Act. (further can be referred on http://www.nma.gov.in:8080/web/nmas/about-us#_)

The Ancient Monuments and Archeological Sites and Remains(Amendment and Validation) Act, 2010 and the Delhi Ancient and Historical Monuments and Archeological Sites and Remains Act, 2004

The provisions for the preservation of Ancient and Historical Monuments and Archaeological Sites and Remains for 'Prohibited area' and 'Regulated area' vary in The Ancient Monuments and Archeological Sites and Remains(Amendment and Validation) Act, 2010. For Example: The Ancient Monuments and Archeological Sites and Remains(Amendment and Validation) Act, 2010 declares a distance of one hundred meters in all directions as the prohibited area or protected monument. While, the Delhi Ancient and Historical Monuments and Archeological Sites and Remains Act, 2004, mentions an area up to fifty meters from the protected limits of monument to be declared as prohibited area for any construction and mining activities near or adjoining protected monuments and further beyond it up to one hundred meters as regulated area in which construction and mining activities can be undertaken only after getting permission of the government and further subject to any rules made under this Act.

Department of Archaeology, Government of National Capital Territory of Delhi.

- The monuments of local importance found worth protection are looked after by the respective state governments under their own acts through their respective State Departments of Archaeology.
- The department undertakes the functions of survey, listing, documentation, protection, conservation, chemical preservation, illumination, maintenance, landscaping, development and beautification of ancient monuments of local importance worth protecting in Delhi under the provisions of "The Delhi Ancient and Historical Monuments and Archaeological Sites and Remains Act, 2004", (DAHMSAR Act 2004)

Source: http://www.delhi.gov.in/wps/wcm/connect/doit_art Art+Culture+and+Language/Home/

Unified Building Bye-laws 2016:

- The Unified Building Bye-Laws 2016, Annexure -II Conservation of heritage sites including heritage building, heritage/ precincts and natural feature areas, describes in detail the various aspects of building preservation and conservation. (For details, refer Annexure - II, Unified Building Bye-Laws 2016). The grading of Listed Heritage Buildings/ Listed heritage Precincts and the respective guidelines for development and permission are mentioned in detail in the Annexure-II.
- The provisions for the maintenance of the protected monuments in the Delhi Ancient and Historical Monuments and Archeological Sites and Remains Act, 2004 vary from the Unified Building Bye-Laws 2016, Annexure -II.
- For Example: In Unified Building Bye-Laws 2016 Annexure II, it shall be duty of the owners of heritage buildings and building in heritage precincts or in heritage streets to carry out regular repairs and maintenance of the buildings. The Government, the Municipal Corporation of Delhi or the Local Bodies and Authorities concerned shall not be responsible for such repair and maintenance except for the buildings owned by the Government, the Municipal Corporation of Delhi or the other local bodies. (As per 1.2 of Unified Building Bye-Laws 2016 Annexure - II)
- Whereas, as The Delhi Ancient and Historical Monuments and Archaeological Sites and Remains Act, 2004", (DAHMSAR Act 2004) the Director may, with the approval of the Government, propose to the owner of a protected monument to enter into an agreement with the Government within a specified period for the maintenance of the monument. Detail provisions can be referred in (6. Maintenance of protected monument by agreement) The Delhi Ancient and Historical Monuments and Archaeological Sites and Remains Act, 2004", (DAHMSAR Act 2004)

The provision for maintenance of heritage buildings/ precincts vary in both, Unified Building Bye-Laws 2016 and The Delhi Ancient and Historical Monuments and Archaeological Sites and Remains Act, 2004, which fall in NCT. There is a need for a unified provisions and regulations to conserve and protect the local heritage which are huge in numbers. The unified provisions will facilitate smooth approval for the proposals.

1.10 Budget and man power information allotted for the monuments/notified heritage building/precincts for most of the stake holders are not available. Detailed level data is required for these stakeholders for resource allocation.

- With Delhi's rich heritage, it is significant to have allocated funds for maintenance and up-keep of the monuments and its precincts.
- A large number of heritage monuments are in state of neglect due to inappropriate funds and lack of maintenance. Department of State Archaeology, Government of National Capital Territory of Delhi has a sum of Rs. 1244 lakhs under Plan and Rs. 261 lakhs under Non-plan is allocated in R.E. 2016-17.
- For allocation of such funds, the detailed information about the stakeholders is unavailable.

COMPREHENSIVE HERITAGE MASTER PLAN

49

8. Conclusions:

Table 1: ASI HERITAGE LIST

ASI HERITAGE	LIST									
NAME	LOCATION	GEO - COOR- DINATES	NOMENCLATURE	SOURCE	LOCATION MAP	PRECINCT LAYOUT	BUILDING LAYOUT	LAND OWNERSHIP	ADVISORS	REI
Bastion, where a wall of Jahan pan- ah meets the wall of Rai Pithora fort. Adchini		28°32′03.21"N 77°11′26.21"E	ASI/01	ASI Monu- ments list		ASI/2		ASI	ASI	
Ramp and gate- way of Rai Pitho- ra's Fort		28°32′11.99"N 77°10′53.84"E	ASI/02	ASI Monu- ments list		C.	ASI/1	ASI	ASI	
Marble Tomb re- puted to be that of Newab Bahadur- Jawid Khan	Aliganj		ASI/03	ASI Monu- ments list	Unknown	Unknown		ASI	ASI	Cou be f on r
Lal Bangla		28°36′01.21"N 77°14′17.64"E	ASI/04	ASI Monu- ments list		NDMC/I/16 DO ASI/04 NDMC/II/	47	ASI	ASI	
Khair-ul-Manzil		28°36′26.94"N 77°14′22.95"E	ASI/05	ASI Monu- ments list		ASI/40 NDMC/120 ASI/26 ASI/07 ASI/05		ASI	ASI	

Table 2: ZONE A - MCD - GRADE -I

ZONEA-N NAME	UCD - GRAI	JE I GEO - COOR- DINATES	NOMEN- CLATURE	SOURCE	LOCATION MAP	PRECINCT LAYOUT	BUILDING LAYOUT	LAND OWNERSHIP	ADVISORS MAINTENANCE	REMARKS	FUTURE ACTION
ldgah	West of Paharganj	28°39′13.43″N 77°12′42.62″E		Notified Heritage list MCD from HCC				Wakf Board	INFORMAT NOT AVAILABI		
atehpuri Masjid		28°39'24.05"N 77°13'21.47"E		Notified Heritage list MCD from HCC	S DOUTING	A/MCD/II/29	0/1/2	Public			

The inventory of listed and notified heritage structures mentions the location map, precinct layout,Whereabuilding layout, land ownership and advisors of the structure/precinct. It also denotes the maintenance, re-table:2).marks and future action to be taken for the monument and its precincts. The detail inventory of the lists byIt is reqASI, have the details upto column no. 10, as ASI is advisor for ASI listed monuments. (as above in Table:1)servation of her

Whereas for MCD and NDMC listed monuments, the list of advisor is unavailable (as shown in 2).

It is required to explore the remaining aspects further, in detail to ensure the preservation and conservation of heritage buildings and precincts.



9. Annexure:

9.1 Notified Monuments: ASI Heritage List

Bastion, where a wall of Jahan panah meets the wall of Rai	Adchini
Pithora fort.	
Ramp and gateway of Rai Pithora's Fort	Adchini
Marble Tomb reputed to be that of Newab BahadurJawid Khan	Aliganj
Lal Bangla	Babarpur(Kaka Nagar)
Khair-ul-Manzil	Babarpur Bazipur(Kakanagar)
Kos Minar or Mughal Mile stone	Babarpur Bazipur(Kakanagar)
The Moti Gate of Shershah, Delhi	Babarpur Bazipur(Kakanagar)
Begampuri Masjid	Begampur
Phool Chadar aquduct near Najafgarh Jhil aquduct	Chaukri Mubarakabad
Lal Gumbad	Chirag Delhi
Tomb of Bahlol Lodi	Chirag Delhi
Ajmeri Gate	Bazar Ajmeri Gate
Alipur	Delhi-Alipur
Ashoka'a pillar	Ferozabad(Ferozshah Kila or
	Vikram Nagar Colony)
Bara Khamba Cemetry	Imperial City
, Chauburji	Ridge near Hindura Hospital
Eremo Cementry	Kishanaganj Railway Stn.
Delhi fort or Lal Qila, Naubat Khana, Diwan-i-am, Mumtaz	Red fort
Mahal' Rang Mahal, Baithak, Maseu Buri, diwan-i-Khas' Moti Mas-	
	Daryaganj
	North Ridge near flag Staff
0 0	tower, Civil Lines.
	North Ridge near flag Staff
	tower, Civil Lines.
,	Safdarjang Fly over
	400 yards North of Cheuburji
	Connaught place
	Kashmeri Gate
the Kashmeri Gate on the side and on the other upto and	
including the water Bastions at the Northern corner of the	
wall and also including the dith outside the City wall where	
this is exposed.	
Kotla Ferozabad with the remaining walls, bastions and gate-	Two furlangs east of jail and
	three furlangs due south of S.E.
	Corner of Shahjahanabad, Delhi
	Three furlang due south of
-	Delhi Gate,
of Shershah.	
	Marble Tomb reputed to be that of Newab BahadurJawid Khan Lal Bangla Khair-ul-Manzil Kos Minar or Mughal Mile stone The Moti Gate of Shershah, Delhi Begampuri Masjid Phool Chadar aquduct near Najafgarh Jhil aquduct Lal Gumbad Tomb of Bahlol Lodi Ajmeri Gate Alipur Ashoka'a pillar Bara Khamba Cemetry Chauburji Eremo Cementry Delhi fort or Lal Qila, Naubat Khana, Diwan-i-am, Mumtaz Mahal' Rang Mahal, Baithak,Maseu Burj, diwan-i-Khas' Moti Mas- jid, sawan Bhadon ,Shah Burj, Hammam with all surrounding including the gardens, paths, terraces and water courses. Delhi Gate Enclosure containing the grave of Lt. Edwards and others, murdered in 1857. Enclosure containing the grave of Lt. Edwards and others, murdered in 1857. Enclosure containing the grave of Lt. Edwards and others, murdered in 1857. Enclosure wall with Tomb of Najaf Khan Flag StaffTower Jantar Mantar Kashmeri Gate and portion of the City Wall on either side of the Kashmeri Gate on the side and on the other upto and including the water Bastions at the Northern corner of the wall and also including the dith outside the City wall where this is exposed.

Sr No.	Name of Monuments/ Sites	Location
28.	The Mosque	Qudsia garden
29.	Mutiny telegraph Memorial	In front of Old Telegraph Build-
		ing, Kashmeri Gate,
30.	Nicholson (Or Kashmeri Gate) Cemetery	Kashmeri Gate
31.	Nicholson statue and its platform and the surrounding gardens	Outside Kashmeri Gate
	paths and enclosure wall.	
32.	Old Baoli immediately to the west of Hindu Rao's House.	On the ridge, Delhi
33.	The Old Entrance Gateway of the Garden.	Qudsia Delhi
34.	The Pirghaib to the north and near Hindu Rao's House	On the ridge , Delhi
35.	Portion of City wall near which Brij Jahn Nicholson was mor-	On the ridge , Delhi
	tally Wounded on 14th Sept. , 1857.	
36.	The Punjabi gate in the Roshanara bagh	Opposite Municipal Board
		school, Subji Mandi
37.	Purana Quila (Inderpat) or Delhi With all its walls Arcades,	Two miles south of the Delhi
	gateways and Bastions, gardens, the Mosque of Sher Shah (Kila	Gate of Shahjahanabad, Delhi
	Kohna Masjid). The Sher Mandala and entrances to Subtera-	,,,,,
	nean passages.	
38.	Rajpur (Mutiny cemetery)	Old Rajpur Cantonment, North
50.		Distt.
39.	The remaining gateways of the old Magazira with their adjoin-	The post office , Delhi
57.		
40.	ing buildings. Sher shah's gate with the adjoinining curon walls and Bastions	Opposite purana Qila immedi-
10.	and the remains of the double line of structure to its front	
	and the remains of the double line of structure to its front	ately North-east of the Khairul
41.	Site of Siggs better (Known as the Communications Batter)	Manazil Mosque
41.	Site of Siege battery Known as the Sammy House Battery	300 Yards East of mutiny memo
	bearing the following Inscriptions Battery , Sammy house, Ma-	rial
	jor Remington Tank, RA Commanding armament 89 pounds.	
	To command ground near Mori Bastion.	
42.	Site of siege Battery with inscription.	East of the Hospital in police
		Line
43.	Site of siege Battery with inscription.	Compound of Curzon House
44.	Site of siege Battery with inscription.	In the garden near south west
		entrance to Delhi Club Ground
45.	Sunehri Masjid near Delhi Fort	Delhi Fort
46.	Tomb of Capt. Mac. Barnatt & others who fall in an attack on	Kishan Ganj
	Kishanganj.	
47.	Tomb of Ghiasuddin Khan,	Tughlaqabad
48.	Tomb of Roshanara & Baradari	Sabzi Mandi
49.	Tomb of Razia Begum in Mohalla Bulbuli Khana	Shahjahanabad
50.	Tomb of Safdarjang (Mirza Muqim Mansur Ali Khan) with all	Lodhi Road, New Delhi
	the enclosure walls, gateways, gardens and the mosque on the	
	eastern side of the garden.	
51.	Tripolia Gateways	Delhi-Karnal Road
52.	Uggar Sain's Baoli	Near Jantar Mantar

PLAN	
MASTER	
HERITAGE	
JMPREHENSIVE	
ы С	

Sr No	Name of Monuments/ Sites	Location
53.	Tomb of Darya Khan	
53. 54.	Baoli at Ghiaspur	Nizammuddin
55.	Tomb of Mirza Muzaffer, Chota Batasha No. 153, Ghiaspur	Nizammuddin
56.	Kos Minar or Mughal Mile stone	Nizammuddin
57.	The Moti Gate of Shershah, Delhi	Nizammuddin
57.		Nizammuddin
	Tomb of Nizamuddin Aulia, Ghiaspur No. 197	
59.	Unknown tomb Ghiaspur 153,	Chaukri Mubarakabad
60.	i. The tomb of Ferozshah ii. Domed Building to the west of	Hauz Khas
	No.1 iii. Dalan between 1&2 iv. Domed Building & its court	
	to the south of No. 3, v. Dalans and all ruined Buildings to the	
	north of no. I and existing upto No.10 vi. Five Chhatris to the	
	case of No. 1& No.5 vii. Old Gate to the north of No.6 viii.	
	Three Chhatris to the north-west of No.7	
	ix. Ruined courtyard and its Dalans with the Domed building	
	to the north-west to the No.8	
	x. Old wall running east from No.4 xi. 2.23 Acres of land sur-	
	rounding the above monuments and bouded on the North	
	by house of Chhange and Mehra Chand sons of Hansram and	
	house of Uderam, son of Kusha South Ghairmunkan Resta East	
	By village site belonging to village community house of Nots	
	Zadar sons of Jai Singh Chhamar and field Nos. 338 & 331	
	belonging to Naider and others West By field no. 185 belong-	
	ing to Udaram, son of Kusal Jat and field No. 186 belonging to	
	Jagins and Sajawal Rajput, No. 195 Ghairmunkin Johar, common	
	of Jats and Musalmans and filed no. 196, Ghairmunkin Pall.	
61.	Bag-i-Alam Gumbad with a Mosque	Humayunpur
62.	Kali Gumti	Humayunpur (Hauz Khas)
63.	Tefewala Gumbad	Humayunpur Deer Park (Hauz
		Khas)
64.	Arab Sarai	Patti, Ghiapur in Hauz Inderpat
65.	The Gate way of Arab Sarai facing North towards Purana Qila	Near Arab Sarai Village
66.	The Gate way of Arab Sarai facing East towards the tomb of	Near Arab Sarai Village
	Humayun	
67.	Remainig Gateways of Arab Sarai and of Abadi-Bagh-Buhalima	Near Arab Sarai Village
68.	Lakhar wal Gumbad (Tomb)	Inderpat Estate (Sunder Nurs-
		ery), Near Delhi Public School,
		Mathura Road, Nizamuddin
69.	Sunderwala Burj	Inderpat Estate (Sunder Nurs-
		ery)
70.	Sunderwala Mahal	In village Kalusarai (Sarvapriya
		Vihar)

Sr No.	Name of Monuments/ Sites	Location
71.	Bijay Mandal, neighbouring domes, buildings and dalan to north	In village Kalusarai (Sarvapriya
	of Begumpur	Vihar)
72.	Old Lodi Bridge with approaches	Near tomb of Sikander Lodi,
		Khairpur
73.	Mosque with the dalans and courtyard and the Bara Gumbaj	On the ridge, Delhi
	(the domed entrance to the mosque)	
74.	The tomb of Mohammed Shah known as Mubarak Khan- Ka-	In village Kalusarai (Sarvapriya
	Gumbaz	Vihar)
75.	Tomb of Sikander Lodi with its enclosure wall and bastions,	Khairpur
	gates & compound	
76.	Unknown tomb with blue tiles decoration known as Shisha	Khairpur
	Gumbad	
77.	Bandi or Poti ka Gumbad III-280	Kharera village between Hauz
		Khas and Qutab road
78.	Biran-Ka-Gumbad-282	Kharera village between Hauz
		Khas and Qutab road
79.	Biwi or Dadi-ka-Gumbad-281	Kharera village between Hauz
		Khas and Qutab road
80.	Chor Minar No. 289 Vol III	Kharehra (Hauz Khas Enclave)
81.	Choti Gunti	Kharehra village Green Park
82.	Idgah of Kharehra No. 287,Vol III	Kharehra village
02.		Hauz Khas Enclave
83.	Nili Mosque	Kharehra village
		Hauz Khas Enclave
84.	Sakri Gumti-284	Kharehra village Green Park
85.	Khirkee Masjid	Village Khirkee
86.	Satpula-III –216	Village Khirkee
87.	Tomb of Usuf-Quttal	At Khirkee in field no.81 min,
		Property of Shamlat deh.
88.	Jahaz Mahal	Mehrauli
89.	Shamsid Tallab together with platform entrance gates.	Mehrauli
90.	Moti Masjid	Mehrauli
91.	Old Palace of Bahadur Shah II alias Lal Mahal in Mehrauli	Mehrauli
92.	Bara Khamba-285	Kherera village tombs betweer
		Hauz Khas, Qutab raod
93.	The Qutab Archaeological area as now fenced in, including	Mehrauli
	the Mosque, Iron Pillar, Minar of Qutab-din, unfinished Minar,	
	all colonnads, screen arches, tomb of Altmash, college, build-	
	ings of Aluddin, Tomb of Imam Zamin and all carved stoens in	
	the above area with gardens, paths and water channels, and	
	all gateways including the Alai-Darwaza , also all graves in the	
94.	above area Tomb of Adam Khan (Rest House)	Mehrauli

Sr No.	Name of Monuments/ Sites	Location
95.	Tomb and Mosque of Maulana Jamali Kamali	Mehrauli
96.	Wall mosque	Mehrauli
97.	Walls of Lal Kot and Rai Pithora's fort from Sohan Gate to	Mehrauli Kh. No. 1783, 1765,
	Adam Khan's tomb including the ditch where there is an outer	1766, 1767, 1770, 1772, 1773,
	wall	1798 & 1764
98.	Walls of Lal Kot and Rai Pithora's fort at the point where they	Near Jamali Kamali's Mosque
	meet together	Mehrauli Kh. No. 1754, Loddho
		Sarai Kh.No. 86,87
99.	Wall of Rai Pithora's fort including gateways and bastions	Nizammuddin
100.	Gates and walls of Mubarakpur, Kotla in village Mubarakpur	Mehrauli
101.	Moti-ki-Masjid	village Mubarakpur, Kotla
102.	Inchla Wali Gunti	Behind south externsion Part II.
103.	Kala Gumbad	village Mubarakpur, Kotla
104.	Tombs of Bade-Khan, and Mubarakpur Kotla, Kotla	village Mubarakpur, Kotla
105.	Tombs of Chote Khan, Mubarakpur	Mohammed pur village II, 304
106.	Tomb of Mubarik in Mubarakpur, Kotla	Kotla
107.	Mosque attached to Mubarak shah Tomb	village Mubarakpur, Kotla
108.	Tomb of Bhura Khan	village Mubarakpur, Kotla
109.	Tin Burji Walla Gumbad	Mohammed pur village II, 304
110.	Unnamed tomb	Mohammed pur village , 305
.	Baoli	Munirka II. 318.
2.	Munda Gumbad	Munrika 302.
3.	Unnamed Mosque	Munirka 314.
4.	Unnamed Tomb	Munirka 313.
115.	Unnamed Tomb	Munirka 315.
116.	Unnamed Tomb	Munirka 316.
7.	Unnamed Tomb	Munirka 317.
8.	i. Unnamed Mosque	Munirka 321& Munirka 322
	ii. Unnamed Tomb	
119.	Wajir pur- ki-Gumbad	Munirka 312
120.	The Afsah-walla-ki-Masjid situated outside the west gate of	Nizammudin
	Humayun's tomb with its dalans and paved court bounded on	
	the east by Humayun's tomb on the west by Abadi Arab Sarai	
	on the north by road and Khasra No. 252 and on the south by	
	Abadi Arab Sarai	
121.	Bara Khamba outside north entrance to shrine	Nizammudin
122.	Bara Pulah bridge near Nizammudin	South of Nizammudin
123.	Chausath Khamba and tomb of Mirza Nizammudin Aziz-ka-	Nizammudin
	Kokaltash	
124.	Grave of Jahanara Begum	Nizammudin
125.	Grave of Mohammed Shah	Nizammudin
126.	Grave of Mirza Jahangir	Nizammudin

Sr No.	Name of Monuments/ Sites	Location
127.	Humayun's tomb, its platforms, garden, enclosure walls and	Nizammudin
	gateways Khasra No. 258 bounded on the east by Khasra	
	No.180&181&244 of Miri Singh and on west by Kh. No.	
	268&253 on the north by Khasra No. 266, on the south by Kh	
	No. 245 of Miri Singh & Kh. No. 248 & 249 of Sayyed Mohum-	
	mad	
128.	Nila Gumbad outside the south corner of the enclosure of	Nizammudin
	Humayun's tomb (Kh. No. 243) bounded on the east by Kh.	
	No. 182, on the west by Humayun's tomb, on the north by Kh.	
	No. 181 & on the south by Kh. No. 244 of Miri Singh	
129.	Nili Chhatri or Subz Burz .	Nizammudin East
30.	Tomb of Afsar-wala immediately near to the south of Afsar-	In village Kalusarai (Sarvapriya
	wala-ki-Masjid	Vihar)
3 .	Tomb of Atgah Khan	Nizammudin
132.	The tomb of Isa Khan with its surrounding enclosure walls and	Nizammudin
	turrest garden gateways and mosque (Kh. No. 281) bounded	
	on the east by Arab Sarai Kh. No.236 on the west by Kh. No.	
	283 graveyard of Piare Lal and K.No. 283 of Bddon on the	
	north by Kh. No. 236 of Pandit Brij Vallabh and on the south by	
	Arab Sarai Kh. No. 238.	
133.	Tomb of Khan-i-Khana	Nizammudin
134.	Tomb with three domes near Rly.Station	Nizammudin
135.	Sikargah Kushak-II -327	Old Kushak Village
136.	Gateways of Badli-Ki-Sarai	Kharehra (Hauz Khas Enclave
137.	Tomb of Sheikh Kaburuddin also known as Rakabwala Gum-	Kharehra village Green Park
	bad in field no.84 min. situated at sarai Shah 31 property of	
	Thoks Shahpur and Adhehini	
138.	Ruined line of walls, bastions & gateways of siri Kh. No. 88, 265	Kharehra village
	&447 at village Shahpur Jat	Hauz Khas Enclave
139.	Internal buildings of Siri Mehammadi wali-Kh. No. 14 Shahpur	Shahpur Jat
	Jat Bul-Bul-Ki-Kh. No. 256 Shahpur Jat Makhdum ki Kh. No. 255	
	Shahpur Jat Baradari Shahpur Jat Motiyan wala dome Shahpur	
	Jat Thana wala Shahpur Jat	
140.	Nai-ka-kot.	Tughlaqabad. Kotla
4 .	Tomb of Ghiyasuddin Tughlaqabad. walls and bastions, gates	Tughlaqabad.
	and cause way including the tomb of Dad Khan	
142.	Tomb of Mohammed Tughlaqabadshah	Badarpur Zail
143.	Walls of old city of Tughlaqabad.	Badarpur Zail
144.	Walls, gateways bastions and internal buildings of both inner	Tughlaqabad.
	and outer citadels of Tughlaqabad fort	0

Sr No.	Name of Monuments/ Sites	Location
145.	Walls, gate and bastions of Adilabad (Mohammad-	Tughlaqabad.
	bad) and causeway leading there to from Tughlaqa-	
	bad.	
146.	The Tomb	Wazirabad
147.	The mosque	Wazirabad
148.	Neighbouring Bridge	Wazirabad
149.	Mound known as Jaga Bai comprise in part of surve	Jamia nagar
	plot no. 167	
150.	Ashoka rock Edict	East of Kailash colony
151.	Mandi Mosque	Ladho Sarai
152.	Rajon-ki-Bain with Mosque and Chhatri	Ladho Sarai
153.	Badun Gate	Ladho Sarai
154.	Gateway of Lal kot	Ladho Sarai
155.	Gateway of Rai Pithoria's fort	Ladho Sarai
156.	Walls of Rai Pithora's fort and Jahan Panah at the	Hauz Rani and Lado Sarai
	point where they meet together	
157.	Tomb of Sultan Ghari	Nalikpur Kohi
158.	Baoli known as diving wall locally known as (Candak-	Mehrauli
	ki-baoli)	
159.	Enlosure containing the tomb of Shah Alam Bahadur	Mehrauli
	Shah, Shah Alam to and Akbar Shah II	
60.	Houz Shamsi with central red stone pavilion situ-	Mehrauli
1001	ated at Mehrauli in field No. 157-81, 1586-97, 1614	
	&1624	
161.	Iron Pillar Hindu	Mehrauli
161.	Anceint Mosque	Palam
163.	Sheesh Mahal	Shalimar Garden Village Hyderpur
164.	Ashokan Pillar	On the Ridge between Hindu Rao Hos-
101.	/ SHOKAH F IIIai	
165.	Sarai Shahji	pital Malaviya Nagar
165.	Azim Khan Tomb	Lado Sarai
167.	Mazar of Sheikh Muhammad Ibrahim Zauq	ChindBagh, Kadam Sherif, Paharganj, Delh
168.	Fortification Wall Asad Burj, Water gate, Delhi Gate,	Red Fort, Delhi
100.		
169.	Lahori Gate, Jahangiri Gate, Chhattra Bazar, Baoli Fortification walls, Gates, Bastions and Ancient Build-	Bela Road
107.		
170	ings of Salimgarh Fort	Anari Deed
170.	Portion of the City Wall of Shahajanabad Sat Narain Bhawan	Ansari Road
171.	Sal indídili DíidWali	Sat Narain Bhawan, Delhi Sadhora Khurd,
172		Dina Nath Marg,
172.	Balban Khan's Tomb & Jamli Kamali	Lado Sarai, Mehrauli, Delhi
173.	Unknown Tomb in the vicinitty of Jawahar Lal Nehru	Pragati Vihar, New Delhi
	Stadium	
174.	Mazar of Mirza Ghalib	Nizammudin

9.2 MCD Notified Heritage List

Sr N	o. Name of Monuments/ Sites	Location
I(A)	ZONE-A (WALLED CITY) (GRADE-I)	
١.	ldgah	West of Paharganj
2.	Fatehpuri Masjid	Chandni Chowk
3.	Old Delhi RailwayStation	S.P. Mukherji Marg
4.	Sunehri Masjid	Chandni Chowk
5.	Gurudwara Sis Ganj	Chandni Chowk
6.	St. Mary's Church	S.P. Mukherji Marg
7.	Gateway of Zinat Mahal	Lal Kuan
8.	Lal Mandir	Chandni Chowk
9.	Bridge near Lahore Gate, Red Fort	Red Fort
10.	Mosque of Ghaziuddin Khan	Ajmeri Gate
11.	Anglo-Arabic Public School	Ajmeri Gate
12.	Rehmani Masjid	Ajmeri Gate
13.	Holy Trinity Church	Turkman Gate
14.	Mosque Shah Gulam Ali	Kuncha Mir Hashim, Turkman Gate
15.	Dargah Shah Gulam Ali	Kuncha Mir Hashim, Turkman Gate
16.	Sunehri Masjid	West of Netaji Subhash Marg, Daryaganj
17.	Shroff Eye-Hospital	Daryaganj
18.	City Wall Wouth Darya Ganj	Daryaganj
19.	Mortello Tower	Daryaganj
20.	Town Hall	Chandni Chowk
21.	Company Bagh	North of Town Hall
22.	State Bank of India	Chandni Chowk
I (B)	ZONE-A (WALLED CITY) (GRADE-II)	
Ι.	Dispensary Lady Reading Health School	Sadar Bazar
2.	Outer Gateway Qila Qadam Sharief	Nabi Karim
3.	Inner Gate Qila Qadam Sharief	Nabi Karim
4.	Mosque Qila Qadam Sharief	Qila Qadam Sharief
5.	Gateway of Qadam Sharief Shrine	Nabi Karim
6.	Qadam Sharief Shrine	Nabi Karim
7.	Firoz Shah's Mosque	Nabi Karim
8.	Hari Masjid	Chuna Mandi Paharganj
9.	Chitra Gupta Temple	Paharganj
10.	Mosque	I I 6, Main Bazar Road, Paharganj
.	Municipal Corporation Primary School	Main Bazar Road, Paharganj
12.	Residence	110, Gali Krishna, Paharganj
13.	Residence	104, Gali Krishna, Paharganj
14.	Tomb	Qutab Road
15.	Mosque/Imambara	Qutab Road
16.	Shivalaya	New Delhi Railway Station
17.	Mosque	New Delhi Railway Station
18.	Police Station	Sadar Bazar
19.	Balika Chaman	New Delhi Railway Station
20.	Northern Railway Rest House	Connaught Place
21.	Sarhindi Masjid	Lahori Gate
22.	Gular Wali Masjid	Fatehpuri

Sr No.	Name of Monuments/ Sites	Location
23.	Ghazi-Ud-Din's Mosque	Fatehpuri
24.	Muhtasib's Mosque	Fatehpuri
25.	Gateway	Tilak Bazar, Fatehpuri
26.	Masjid Ramzan Shah	Fatehpuri
27.	Haveli	6312, Bazar Naya Bans, Fatehpuri
28.	Durga Mandir, Shivalaya	Fatehpuri
29.	Hauzwali Masjid	Naya Bans, Fatehpuri
30.	Tahawwur Khan's Mosque	Naya Bans, Fatehpuri
31.	Residence	306, Kuncha, Sanjogiram, Naya Bans, Fatehpuri
32.	St. Stephens's Church	Chandni Chowk
33.	Dharamshala Rai Sahib Lala Laxmi Narayan	Church Mission Road, Fatehpuri
34.	Bhairav Mandir	Chandni Chowk
35.	Municipal Corporation Primary Girl's School	Kuncha Ghasiram, Chandni Chowk
36.	Gateway	154, Kuncha Ghasiram, Chandni Chowk
37.	Namak Haram Ki Haveli	Kuncha Ghasiram, Chandni Chowk
38.	Namak Haram Ki Haveli	316, Kuncha Ghasiram, Chandni Chowk
39.	Gateway	759, Katra Neel, Chandni Chowk
40.	Shivalaya Kunniji Maharaj	793, Katra Neel, Chandni Chowk
41.	Manakchanda & Visvesvaranath's Shivalaya	577, Katra Neel, Chandni Chowk
42.	Bada Shivalaya	701, Katra Neel, Chandni Chowk
43.	Residence	574, Katra Neel, Chandni Chowk
44.	Shivalaya Ghanteshwar Mahadev	598, Katra Neel, Chandni Chowk
45.	Residence	575, Katra Neel, Chandni Chowk
46.	Residence	596, Katra Neel, Chandni Chowk
47.	Dhumimal's Shivalaya	602, Ghanteshwar Mahadev, Katra Neel, Chandni
		Chowk
48.	Pandit Hari Ramji Ka Shivalaya	689, Katra Neel, Chandni Chowk
49.	Dharamshala	I, Bagh Diwar, Fatehpuri
50.	Temple, School	2, Bagh Diwar, Fatehpuri
51.	Anz Grindlays Building	534, Chandni Chowk
52.	Union Bank of India Building	628, Chandni Chowk
53.	Oriental Bank of Commerce Building	681, Chandni Chowk
54.	Gateway of Katra Neel	Katra Neel, Chandni Chowk
55.	Lala Chunna Mal's Haveli	Katra Neel, Chandni Chowk
56.	Mirza Ghalib's House	2298, GaliQasim Jan, Ballimaran, Chandni Chowk
57.	Mirza Ghalib's In-Laws House	Ballimaran
58.	Mahadev Mandir	S.P. Mukherji Marg
59.	Police Station	Chandni Chowk
60.	Punjab National Bank Building	458, Katra Mohan, Chandni Chowk
61.	MCD Office	Kucha Bagh, Chandni Chowk
62.	Hakim Mihr Ali Shah's Mosque	Gali Kucha Bagh, Chandni Chowk
63.	Northbrook Fountain	Chandni Chowk
64.	Central Baptist Church	Chandni Chowk
65.	Gujrati Temple	1739, Dariba Kalan
66.	Hardayal Municipal Public Library	Gandhi Ground, Chandni Chowk
67.	Gateway	2255, Kaudiya Pul, Chandni Chowk
68.	Bhagirath Palace	Chandni Chowk

Sr No.	Name of Monuments/ Sites	Location
69.	Fort View Hotel	Chandni Chowk
70.	Office Block	Bazar Lal Kuan
71.	Gateway	Bazar Lal Kuan
72.	Yogmaya Mandir	Kuncha Sanjogiram Bazar, Naya Bazar
73.	MCD Dispensary	Lal Kuan
74.	Residence	2154, Mohall Rodgaran, Lal Kuan
75.	Graves Enclosure of Nawab Iradatmand	Mohalla Rodgaran, Lal Kuan
	Khan & Nawab Musayar Khan	
76.	Gateway	Bazar Sikriwalan
77.	Sikriwalan's Mosque	Bazar Sikriwalan, Hauz Quazi
78.	Masjid Mubarak Begum	Bazar Sikriwalan, Hauz Quazi
79.	Hauz Quazi Mosque	Hauz Quazi Chowk
80.	Gateway	Gali Qasim Jan, Ballimaran, Chandni Chowk
81.	Residence	2168, Gali Qasim Jan, Ballimaran, Chandni Chowk
82.	Haveli	2160, Gali Ahata Kale Saheb, Ballimaran, Chandni
		Chowk
83.	Hindustani Dawakhana	Ballimaran, Chandni Chowk
84.	Gateway	3639, Chawri Bazar
85.	Shri Digamber Jain Naya Mandir	Opposite 2318 Dharampura
86.	Anand Aushadhalya	Ballimaran, Chandni Chowk
87.	Shri Agrawal Digambar Jain Panchayati	Fatehpuri
	Mandir	
88.	Residence	2293, Dharampura, Fatehpuri
89.	Residence	2218, Dharampura, Fatehpuri
90.	Shri Digambar Jain Maru Mandir	Gali Hanuman Prasad, Masjid Khajoor, Dharampura
91.	Prakash Nursery School	Dharampura, Fatehpuri
92.	Commercial-Cum-Residential Building	114, Gulian Street, Dharampura
93.	Residence	1961, Katra Kushal Rai,Kinari Bazar, Chandni Chowk
94.	Ram Nath Inder Devi Trust	Kinari Bazar, Chandni Chowk
95.	Jain Temple	Kinari Bazar, Chandni Chowk
96.	Naugharana	Kinari Bazar, Chandni Chowk
97.	Nawab Shahib's Mosque	Kinari Bazar, Chandni Chowk
98.	Residence	1514, Kucha-I-Seth, Dariba Kalan, Chandni Chowk
99.	Jain Temple	1541, Dariba Kalan, Chandni Chowk
100.	Jain Temple	1513, Dariba Kalan, Chandni Chowk
101.	Gate to Kuncha-I-Ustad Hamid	Krishna Gali, Jama Masjid
102.	Indraprastha Hindu Girls Senior Secondary	Jama Masjid
	School	
103.	Kasturba Zenana Hospital	Daryaganj
104.	Chatta Agha Jan Masjid	Daryaganj
105.	Baoli	West of A-158, Red Fort
106.	Army Barracks	Red Fort
107.	Guler Wali Masjid	Kuncha-I-Shah Tara, Ajmeri Gate
108.	Unchi Masjid	Kuncha-I-Shah Tara, Ajmeri Gate
109.	Qabronwali Masjid	Kuncha-I-Shah Tara,Ajmeri Gate

Nav Jyoti Public School Jain Mandir Badi Masjid Telion Ka Phatak Kalan Masjid Lal Darwaza L. Madan Mashal Lal Ayurvedic Charitable Haveli Haksar Haveli Bhartiya Bal Sadan Society Dharamshala Lala Pyarey Lal Madho Ram	Location939, Kuncha Pati Ram, Bazar Sitaram908, Kuncha Pati Ram, Near Hauz QaziTurkman GateTurkman GateTurkman GateTurkman GateTurkman GateStarkman Ga
Jain Mandir Badi Masjid Telion Ka Phatak Kalan Masjid Lal Darwaza L. Madan Mashal Lal Ayurvedic Charitable Haveli Haksar Haveli Bhartiya Bal Sadan Society	 908, Kuncha Pati Ram, Near Hauz Qazi Turkman Gate Turkman Gate Turkman Gate Turkman Gate Turkman Gate 2549, Churiwalan, Bazar-Sitaram Bazar-Sitaram
Badi Masjid Telion Ka Phatak Kalan Masjid Lal Darwaza L. Madan Mashal Lal Ayurvedic Charitable Haveli Haksar Haveli Bhartiya Bal Sadan Society	Turkman GateTurkman GateTurkman GateTurkman GateTurkman Gate2549, Churiwalan, Bazar-SitaramBazar-Sitaram
Telion Ka Phatak Kalan Masjid Lal Darwaza L. Madan Mashal Lal Ayurvedic Charitable Haveli Haksar Haveli Bhartiya Bal Sadan Society	Turkman GateTurkman GateTurkman Gate2549, Churiwalan, Bazar-SitaramBazar-Sitaram
Lal Darwaza L. Madan Mashal Lal Ayurvedic Charitable Haveli Haksar Haveli Bhartiya Bal Sadan Society	Turkman GateTurkman Gate2549, Churiwalan, Bazar-SitaramBazar-Sitaram
Lal Darwaza L. Madan Mashal Lal Ayurvedic Charitable Haveli Haksar Haveli Bhartiya Bal Sadan Society	Turkman Gate 2549, Churiwalan, Bazar-Sitaram Bazar-Sitaram
Haveli Haksar Haveli Bhartiya Bal Sadan Society	2549, Churiwalan, Bazar-Sitaram Bazar-Sitaram
Haveli Haksar Haveli Bhartiya Bal Sadan Society	Bazar-Sitaram
Bhartiya Bal Sadan Society	
	Bazar-Sitaram
Enaramonala Laid I jarcy Lai I launo Nam	Bazar-Sitaram
Amrudwali Masjid	Bulbuli Khana, Bazar-Sitaram
Anjuman Masjid	Bazar-Sitaram, Chandni Chowk
Tomb of Shah Turkman	Mohalla Qabrustan,Turkman Gate
Mosque	Bazar Matya Mahal, Near Jama Masjid
Shri Digambar Jain Mandir	Delhi Gate
Masjid Daiwali	Kuncha Chetan, Daryaganj
Dargah Shah Shabir Baksh	505 I, Netaji Subhash Marg, Daryaganj
Masjid Beriwali	5052, Netaji Subhash Marg, Daryaganj
Police Station	Daryaganj
Residence, DCP Central	Daryaganj
H.M.D.A.V. Middle School	Daryaganj
Mosque	Hindi Park, Daryaganj
Phatak Habsh Khan	Tilak Bazar, Fatehpuri
Gateway	Ballimaran, Fatehpuri
Allahabad Bank Building	Chandni Chowk
Gateway to Katra Nawab	Chandni Chowk
Residence	1222, Chandni Chowk
Mahavir Jain Bhawan	1417, Chandni Chowk
Haveli of Ahsanullah Khan	Bazar Sikriwalan, off Lal Kuan
Residence	5012, Phatak Bans, Lal Kuan
Residence	505 I , Bazar, Sikri Walan
Residence	962, Kuncha Pati Ram, Bazar Sitaram
Residence	505, Kuncha Pati Ram, Bazar Sitaram
ONE-A (WALLED CITY) (GRADE-III)	
Lady Reading Health School	Sadar Bazar
Kunwari Begam Ka Burj	Qadam Sharief, Nabi Karim
Enclosure Walls, Qila Qadam Sharief	Qadam Sharief, Nabi Karim
Tomb	Tail Mill Road, Ram Nagar
Mosque	Chitra Gupta Road, Paharganj
Haveli	1573, Main Bazar Opposite Hare Krishna
	Guest House,Paharganj
Bhowani Shankar Ki Kacheri	Fatehpuri Chandni Chowk
	322, Kuncha Ghasiram, Chandni Chowk
,	508, Haveli Haider Quli, Chandni Chowk
	507, Haveli Haider Quli, Chandni Chowk
	Anjuman Masjid Tomb of Shah Turkman Mosque Shri Digambar Jain Mandir Masjid Daiwali Dargah Shah Shabir Baksh Masjid Beriwali Police Station Residence, DCP Central H.M.D.A.V. Middle School Mosque Phatak Habsh Khan Gateway Allahabad Bank Building Gateway to Katra Nawab Residence Mahavir Jain Bhawan Haveli of Ahsanullah Khan Residence

Sr No	Name of Monuments/ Sites	Location
	Residence	509, Haveli Haider Quli, Chandni Chowk
12.	Residence	499, Haveli Haider Quli, Chandni Chowk
12.	Gateway	Farash Khana off Bazar Lal Kuan
13.	Residence	West end of Kinari Bazar, Chandni Chowk
14.		
15.	Gateway	Near Panchayati Jain Mandir
-	Commercial Building	4627-4641, Ajmeri Gate
17.		4642-4649, Ajmeri Gate
18. 19.	M.C.D. Primary Boys School Residence	290-295, Ajmeri Gate
		4140-4141, Gali Shah Tara, Ajmeri Gate
20.	Residence	4346, Kuncha-I-Pandti, Ajmeri Gate
21.	Residence	504, Kuncha Pati Ram, Bazar Sitaram
22.	Residence	901, Kuncha Pati Ram,Bazar Sitaram
23.	Residence	908, Kuncha Pati Ram, Near Hauz Qazi
24.	Residence	834, Mohalla Imli, Bazar Sitaram
25.	Municipal Corporation Ayurvedic Dispensary	1424, Bazar Sitaram
26.	Residence	2837, Rehman Building, Bazar Sitaram
27.	Tomb Raziya Sultan	BulbuliKhana,Turkman Gate
28.	Residence	3460, Netaji Subhash Marg, Daryaganj
29.	Jain Temple & School	Daryaganj
30.	Hotel Moti Mahal	Netaji Subhash Marg, Daryaganj
31.	Commercial Street	8-14, Netaji Subhash Marg, Daryaganj
32.	Residence, Commercial Building	15-16, Netaji Subhash Marg, Daryaganj
33.	Commercial Street	19-23, Netaji Subhash Marg, Daryaganj
34.	Street With 14 Buildings	26-40, Netaji Subhash Marg, Daryaganj
35.	Hindi Park Housing Area	Hindi Park, Daryaganj
36.	Residence	Ansari Road, Daryaganj
37.	Residence, Dr. Ansari's House	I, Ansari Road, Daryaganj
38.	Lal Kuan	Bazar Lal Kuan
2 (A) Z	one B (KAROL BAGH) (GRADE-I)	
Ι.	Mughal Tank	Kanjhaola
2 (B) Z	one B (KAROL BAGH) (GRADE-II)	
Ι.	Shikagarh	Jonti Village, Kanjhaola
2.	Haveli	Jonti Village, Kanjhaola adjacent to Shikargah
3.	Temple	Jonti Village, Kanjhaola
4.	Milestone/Memorial	Tikri Border, Rohatak Road
5.	Ramjas S.S. School	Anand Parbat
6.	Tibia College	New Rohtak Road
7.	Residence	New Rohtak Road, Opposite Tibia College
8.	Lal Masjid	Northern End of Faiz Road, Karol Bagh
9.	Bari Masjid	Bara Hindu Rao
10.	MCD Co-Ed School	Rani Jhansi Road, Bara Hindu Rao
.	MCD Dispensary	Bara Hindu Rao
12.	Shidion Ki Masjid	Karol Bagh
	ONE –B (KAROL BAGH) (GRADE-III)	
<u>- (-) -</u> .	Well	Jonti Village, Kanjhaola
2.	Shivalaya	Jonti Village, Kanjhaola
∠.	Shivalaya	

Sr No	 Name of Monuments/ Sites 	Location
3(A) 2	ZONE-C (GRADE-I)	L
1.	Tank	Kuraini Village, Narela
2.	Coronation Memorial	Kingsway Camp
3.	Faculty of Arts	Delhi University
4.	Delhi University Office	Delhi University
5.	Gwyer Hall	Delhi University
6.	St. Stephen's College	Delhi University
7.	Chapel	St. Stephen College
8.	Old Secretariat	Civil Line
9.	J.P. College for Women	Civil Line
10.	Defence Science Centre	Ring Road,Vidhan Sabha
11.	National Institute of Communicable Diseases	Civil Line
12.	Methodist Church	Tis Hazari
13.	Queen Mary's School	Tis Hazari
14.	Delhi United Christian Sr. Sec. School	Civil Line
15.	Cambridge Brotherhood	7, Court Lane, Civil Line
16.	Hotel Oberoi Maidens	Shamnath Marg, Civil Line
17.	Exchange Store	Shamnath Marg, Civil Line
18.	Maharaja AgrasenPark	Boulevard Road
19.	Madarsa Amima Islama Arabad	Bara Bazar, Kashmere Gate
20.	Office Of The Election Commission	Kashmere Gate
21.	Office of Northern Railways	Kashmere Gate
22.	St. James Church	Kashmere Gate
23.	Skinner Family's Cemetery	St. James Church Compound, Kashmere
		Gate
24.	Post Office	Near Railway Bridge, Kashmere Gate
3(B) 2	ZONE-C (GRADE-II)	
١.	Wall Mosque	Kuraini Village, Narela
2.	Memorial	Azadpur Market, G.T. Road
3.	Coronation Park	Kingsway Camp
4.	Embankment	Majnu Ka Tila
5.	Ammunition Store	Mall Road, Civil Line
6.	Ammunition Store	Mall Road, Civil Line
7.	Ammunition Store	Brig S.K. Majumdar Marg, Mall Road, Civil
		Line
8.	Pathan Ki Masjid	Mall Road, Civil Line
9.	Mosque	G.T. Road, Op. State Bank Colony, Delhi-7
10.	Gateway of Mahaldar Khan's Garden	G.T.Road
11.	Gateway	G.T. Road
12.	Principal's Residence	St. Stephen College
13.	Meena Devi Jindal Medical Institute & Research	Civil Line
	Centre	
14.	Mosque of Shah Wajid	Roshanara Garden
15.	MCD Primary School	Roshanara Garden
16.	Dharamshala	Subzi Mandi

Sr No.	Name of Monuments/ Sites	Location
17.	MCD Primary School	Roshanara Road
18.	Principal's Residence	Queen Mary's School, Tis-Hazari
19.	Mosque	Tis-Hazari
20.	St. Stephen's Hospital	Tis-Hazari
21.	St. Stephen's Hospital Chapel	Tis-Hazari
22.	Residence	10, Under Hill Road, Civil Line
23.	Teacher's Hostel	21, Rajniwas Marg, Civil Line
24.	BM Gange Girl's School	Rajniwas Marg, Civil Line
25.	Chapel	19, Rajniwas Marg, Civil Line
26.	Paulas Sadan	15, Rajniwas Marg, Civil Line
27.	St. Xavier's School	4, Rajniwas Marg, Civil Line
28.	Butler Memorial Girls School	Boulevard Road
29.	Residence	North East of St. Stephen Hospital, Boulevard Road
30.	St. Stephen's Community Centre	Rajpur Road
31.	St. Anne's School	Rajpur Road
32.	Shia Masjid	Mori Gate
33.	Suiwali Masjid	Mori Gate
34.	Ghulam Nabi's Mosque	Mori Gate
35.	Burhya's Mosque	Mori Gate
36.	Gulerwali Masjid	117/1 Ganda Nala, Ram Bazar
37.	James Skinner's House	Kashmere Gate
38.	Badru Din's Grave	Gali Panja, Kashmere Gate
39.	Residence	Opposite Shop No. I 242/05, Chotta Bazar, Kashmere
		Gate
40.	N.C.C. Office	Kashmere Gate
41.	Residence	Behind Bara Bazar, Lala Sultan Singh Estate, Kashmere-
		Gate
42.	School	East of Sultan Singh's Residence, Kashmere Gate
43.	Lal Masjid	Kashmere Gate
44.	Colonnaded Building	MCD Office, Kashmere Gate
45.	Ayurvedic Dispensary	Kashmere Gate
46.	Hamid Ali Khan's Mosque	Kashmere Gate
47.	Kucheri Court for Traffic Offences	Kashmere Gate
48.	Water Bastion	ISBT, Kashmere Gate
49.	NCC Office	Traffic Court, Kashmere Gate
50.	Gallows Bastion	Kashmere Gate
51. 52.	St. James Annexe Delhi College of Engineering	Kashmere Gate Kashmere Gate
52.	Archaeological Museum	Kashmere Gate
53. 54.	Delhi Institute of Technology	Kashmere Gate
55.	Commemorative Column	Lothain Road, Near Post Office
56.	Nigam Bodh Ghat	Kashmere Gate
57.	Northern Railway Officers Rest House	Mukherjee Road

Sr No.	Name of Monuments/ Sites	Location
	ONE-C (GRADE-III)	
I.	Colonial Building	Engineers Office, Brig S.K. Majumdar Marg, Civil Line
2.	Guard House	Hindu College, Delhi University
3.	Residential Building	Sarvodya Vidhyalaya, Roshanara Garden
4.	Hindu Rao Hospital	Civil Line
5.	Residence	8, Under Hill Road, Civil Line
6.	Residence	19, Rajniwas Marg, Civil Line
7.	Residence	Boulevard Road
8.	Residence	Court Road, Rajpur Road
9.	Residence	17, Sham Nath Marg
10.	Canal Rest House	Qudsia Bagh
.	Hamilton Road School	Hamilton Road, Mori Gate
12.	Dargah Panja Sharif	Gali Panja, Chotta Bazar, Kashmere Gate
13.	Bengali Club	Kashmere Gate
4.	Kashmere Gate Market	Kashmere Gate
15.	Circular Baradari	MCD Office, Kashmere Gate
16.	Lothian Bridge	Mukherjee Road, North of Red Fort
17.	Jail	Salimgarh Fort
18.	Museum	Salimgarh Fort
19.	Ammunition Room	Salimgarh Fort
20.	Market	Club Road of Boulevard Road
4 (A) Z	ONE-D (NEW DELHI) (GRADE-I)	
1.	Gateway	On the main entry from Mathura Road,
		NizamuddinVillage
2.	Mirza Ghalib's Tomb	Nizamuddin Village
3.	Tomb	South of D.P.S. Mathura Road
4.	Mosque	Sunder Nursery, Nizamuddin
5.	Tomb of Sayyed Yasin	Mathura Road, Nizamuddin
6.	Gumti of Shaikh Ali	Defence Colony
7.		Defence Colony
4 (D) Z'	ONE-D (NEW DELHI) (GRADE-II) Lok Nayak Jayaparkash Narayan Hospital	Jawahar Lal Nehru Marg
2.	Lok Nayak Hospital Administrative Block	Jawahar Lal Nehru Marg
3.	Mosque Mehndiyan	Near Maulana Azad Medical College
4.	Nursery Mosque	North of Maulana Azad Medical College
5.	Chaunsath Khamba	West of Maulana Azad Medical College
6.	Dargah	West of Maulana Azad Medical College
7.	Jamiat Ulama Hind Masjid	Bhadur Shah Zafar Marg
8.	Tomb of Shaikh Muhammad Sahib	South of Vikas Marg
9.	Mosque	South of Vikas Marg
10.	Hammam	Purana Qila, Mathura Marg
11.	Azimganz Sarai	National Zoological Park, Sunder Nagar
12.	Do Siriya Gumbad	Nizamuddin Village
13.	Tomb	Nizamuddin Village
14.	Gateway	West of Nizamuddin Village

Sr No.	Name of Monuments/ Sites	Location
15.	Gateway	Nizamuddin Village
16.	Khani-E-Duaran Khan's Mosque	Nizamuddin Village
17.	Tomb	North-West Corner of Baoli, Nizamuddin
		Village
18.	Chini Ka Burj	Nizamuddin Village
19.	Tombof Bai Kodaldai	Nizamuddin Village
20.	Arcaded Building	Nizamuddin Village
21.	Gateway to inner Enclosure of Dargah	Nizamuddin Village
22.	Enclosure of Nawab Mustafa Khan	Dargah Complex, Nizamuddin
23.	Jamaat Khana Mosque	Dargah Complex
24.	Tomb	Dargah Complex
25.	Dalan of Mirdha Khan	Dargah Complex
26.	Langar Khana	Dargah Complex
27.	Eastern Gateway of Dargah	Dargah Complex
28.	Gateway of the House of Mirza Jahangir	Dargah Complex
30.	Well	East of Chaunsath Khmbha, Nizamuddin
31.	Gateway	North-west of Chaunsath Khmbha
32.	Khali Masjid	Nizamuddin Village
33.	Gateway of Inner Kot	Nizamuddin Village
34.	Bastion of Inner Kot	Nizamuddin Village
35.	Tomb of Khan-I-Jahan Tilangani	Nizamuddin Village
36.	Wall of Inner Kot	Nizamuddin Village
37.	Shiv Mandir	'G'Block, Nizamuddin West
38.	Chakarwali Masjid	At the intersection of Lodi Road and Mathura
		Road
39.	Tomb	Northern Side of Humayuns Tomb
40.	Gateway	Nizamuddin East Mathura Road
41.	Baoli & Well	North of Mubarak Shah's Tomb, Kotla
12	Conthe Cotto of Katha Mahardaran	Mubarkpur,South Ext.
42.	South Gate of Kotla Mubarkpur	South of Mubarak Shah's Tomb, Kotla Mubara-
12	Consti	
43. 44.	Gumti Bridge	South of Chaupal, Village Kotla Mubarakpur North West Edge of Kotla Mubarakpur
45.	St. Paul's Cathedral	Hospital Marg. Bhogal
46.	Mosque	Masjid Road, Bhogal
47.	MCD Office	Jal Vihar Shiv Mandir Marg, Lajpat Nagar
48.	Shivalaya	Jal Vihar Shiv Mandir Marg, Lajpat Nagar
49.	Gateway of Temple	Kilokri Village
50.	Domed Building	Kilokri Village
51.	Tomb of Kale Khan	Sarai Kale Khan
52.	Tomb of Basti	Defence Colony
53.	Mosque of Basti	Defence Colony
4(C) Z	ONE-D(NEW DELHI) (GRADE-III)	
Ι.	Enclosure	West Of Maulana Azad Medical College
2.	Memorial	Maulana Azad Medical College

Sr No.	Name of Monuments/ Sites	Location
3.	Matka Pir	Mathura Road, South West Corner of Pragati Maidan
4.	Tomb	Delhi Zoo, Mathura Road
5.	Mosque	Lal Bahadur Shastri Marg
6.	Tomb	North of Lal Mahal, Nizamuddin Village
7.	Northern Gateway of Dargah Complex	Nizamuddin
8.	Dalan of Itgad Khan	Dargah Complex, Nizamuddin
9.	Majlis Khana	Dargah Complex, Nizamuddin
10.	Residential	Nizamuddin Village, at the Eastern Gateway of Dar-
10.		gahComplex
.	Gateway leading to the Tomb of Atgan	Nizamuddin Village
	Khan	
12.	Dalans	Atgah Khan Tomb Complex
13.		South of D.P.S Mathura Road
	Wall Mosque	
14.	Well	Humayuns Tomb Complex
15.	Well	Sunder Nursery, Nizamuddin
16.	Grave Platform	East of Bhartiyam, North of square tomb
17.	Chilla Nizamuddin	North of Humayuns Tomb
18.	Western Gateway	Kotla Mubarakpur, South Ext.
19.	Residence	East of Mubarakpur Shah's Tomb, Kotla Mubarakpur,
		South ext.
	ONE-F (GRADE-I)	1
Ι.	Qasai Wala Gumbad	Vasant Vihar
2.	Mosque	Muradabad Pahari, Vasant Vihar
3.	Bara lao Ka Gumbad	Vasant Vihar
4.	Domed Building	MohammadpurVillage
5.	Gumti	Humayunpur Village
6.	Hauz Khas Tank	Distt. Park, Safdarjung Enclave
7.	ldgah	Hauz Khas Village Green Park
8.	Barah Khamba	
9.	Gateway	Masjid Moth
0. .	Tomb Tomb	Gautam Nagar Zamroodpur Village opposite
11.	Tomb	LSR Village
12.	Tomb	Zamroodpur Village
13. 4.	Tomb	Zamroodpur Village behind Chaupal
15.	Tomb	Near H. No. 88 Zamroodpur Village
16.	Mahavir Library	N-Block, G.K-I
17.	Kos Minar	Mathura Road
18.	Baoli	Press Enclave
19.	Kos Minar	Mathura Road, Badarpur Sarai
20.	Central Gateway	Badarpur Sarai
21.	Shahi Masjid	Badarpur Sarai
22.	Southern Gateway	Badarpur Sarai
23.	Kos Minar	Delhi-Haryana Border, Mathura Road
25.		

Sr No.	Name of Monuments/ Sites	Location
25.	Jharna	Ward-8, Mehrauli
26.	Colonnade	DDA Park, Mehrauli
5(B) Z0	DNE-F (GRADE-II)	L. L
1.	Temple	NH. 8 Naval Area, Rao Tula Ram Marg
2.	Two Temple	Rao Tula Ram Marg
3.	Gateway	CAMS Complex, army Cantonment
4.	Tomb	Vasant Vihar
5.	Baoli	Vasant Vihar
6.	Tomb Known As Baradari	Vasant Vihar
7.	Mosque	Basant Lok Mkt., Vasant Vihar
8.	Garden wall	Vasant Vihar
9.	Wall Mosque	Sector-5, R.K Puram
10.	Wall Mosque	Govt. Sr. Sec. School, Sector-5, R.K Puram
.	Mosque	Sector-5, R.K Puram, Adjacent to shopping
		Area
12.	Residence	214,Village, Munirka
13.	Malik Munirka Mosque	117,Village, Munirka
14.	Mosque	Between Sector-3 &Sector-4. R.K Puaram
15.	Mosque of Haji Langa	Sector-3, R.K Puram
16.	Haji Langa Gumbad	Munirka
17.	Tomb	Mohammadpur Village
18.	Maluk Chand ka Gumbad	Humayunpur Village
19.	Dalan	Humayunpur Village
20.	Turrent	Hauz Khas Village
21.	Plinth	Deer Park, Hauz Khas Village
22.	Mosque	Deer Park, Hauz Khas Village
23.	Kali Gumti	Deer Park, Hauz Khas Village
24.	Wall Mosque	Deer Park, Hauz Khas Village
25.	Tuhfewala Gumbad	Deer Park, Hauz Khas Village
26.	Enclosure Wall Of Kharera Village	Aurobindo Marg, Green Park
27.	Mosque	Kharera Village
28. 29.	Mosque of Darwesh Shah Bulbulki	DDA Park opposite Gulmohar Park
30.	Baradari	Sirifort Residential Complex, Sirifort Shahpur Jat Village
31.	Gateway	Kalkaji Mandir
32.	Kalka Mandir	Kalkaji
33.	Dharamshala	Kalkaji Mandir, Kalkaji
33. 34.	Bund	Mahipalpur Village
35.	Mahal	Mahipalpur Village Near Vasant Kunj
36.	Ruins	Sector-C, Pkt9, Vasant Kunj
37.	Enclosure Wall	Vasant Kunj
38.	Tomb	Katwari Sarai Village
39.	Dalan	Katwari Sarai Village
40.	Khangah	Sarvpriya Vihar
41.	Mosque	Kalu Sarai Village

Sr No.	Name of Monuments/ Sites	Location
42.	Chaupal	Kalu Sarai Village
43.	Gateway Of Mosque	Adhchini Village
44.	Mosque	Adhchini Village
45.	Wall Mosque	Lal Gumbad Complex, Malviya Nagar
46.	Wall Mosque	Lal Gumbad Complex, Malviya Nagar
47.	Mahal	Sarai Shahji, Malviya Nagar
48.	Mosque	Sarai Shahiji, Malviya Nagar
49	Enclosure	Sarai Shahji, Malviya Nagar
50	Enclosure	Sheikh Sarai Phase-I
50	Dhukh Bhanjan Gurudwara	Sheikh Sarai Phase-I
52	Kharbuze Ka Gumbad	Sheikh Sarai Phase-I
53	Tomb of Shaikh Alauddin	Sheikh Sarai Phase-I
54	Tomb	Savitri Nagar, Sheikh Sarai Phase-I
55	Tomb of Shaikh Shalahuddin	Sheikh Sarai Phase-I
56	Mosque	Sheikh Sarai Phase-I
57	Tomb	North West of Savitri Nagar Sheikh Sarai
		Phase-I
58	Mosque	Khirki Village
60	Tomb of Shaikh Usman Saiyah	Khirki Village
61	Lal Gumbad-II	Panchsheel Enclave
62	Madarasa Zeenatul	Panchsheel Enclave
63	Northern Gateway of Chiragh Delhi	Chiragh Delhi Village
64	Circular Bastion and Chattri	Chiragh Delhi Village
65	Eastern Gateway and Walls of Chiragh Delhi	Chiragh Delhi
66	Southern Gateway and Walls of Chiragh Delhi	Chiragh Delhi
67	Western Gateway of Chiragh Delhi	Chiragh Delhi
68	Eastern Gateway of Inner Enclosure	Chiragh Delhi
69	Tomb of Roshan Chiragh Delhi	Chiragh Delhi
70 71	Mosque of Farukhsiyar Tomb	Chiragh Delhi
72	Tomb of Shaikh Zainuddin	Dargah Complex, Chiragh Delhi
72	Tomb of the Grand Daughter od Shaikh Farid	Dargah Complex, Chiragh Delhi Shakarganj Chiragh Delhi
73 74	Mosque	Dargah Complex, Chiragh Delhi
75	Mahfil Khana	Dargah Complex, Chiragh Delhi
76	Tomb	Dargah Complex, Chiragh Delhi
77	Tomb	South East Corner Dargah Complex, Chiragh
, ,		Delhi
78	Pahar	Chiragh Delhi
79	Gateway	Near House No. 344, Chiragh Delhi
80	Tomb	South of F-183, Chiragh Delhi Village
81	Tomb of Haji Khanam	Near House No. 344, Chiragh Delhi
82	Jain Temple	Near House No. 341, Chiragh Delhi
83	Hanuman Temple	Chiragh Delhi Village
84	Tomb	South of Lado Sarai near M.B. Road, Mehrauli-
		Mahipalpur Road Intersection

Sr No.	Name of Monuments/ Sites	Location
85	Tomb	Near the Indo Carpor Showroom, Lado Sarai
86	Mosque	Lado Sarai
87	Tomb of Shaikh Haidar	M.B. Road
88	Tomb Kala Gumbad	Tughlakabad Institutional Area
89	Well	Tughlakabad Institutional Area
90	Embankment	Tughlakabad Fort
91	Northern Gateway	Badarpur Sarai
92	Qutab Rest House	Mehrauli
93	The Farmhouse Restaurant	Mehrauli
94	Mehcalf Folly 1,2	Qutub Complex, Mehrauli
95	Colonial Buildiang	Opposite Qutub Complex, Mehrauli
96	Mosque	Opposite Qutub Complex, Mehrauli
97	Chaumukha Darwaza	Mehrauli
98	Residence	Mehrauli
99	Mosque of wafati Shah	Mehrauli
100	Mehrauli Public Library	Mehrauli
101	Haveli	Ward-I, Mehrauli
101	Residence	Near Gateway of Jogmaya Temple, Ward-I,
102	I Asidence	Mehrauli
103	Residence	10/6, Ward-I, Mehrauli
103		10/6, Ward-I, Mehrauli
104	Baradari at Jogmaya Temple	Ward-I, Mehruali
105	Pry. School Residence	10/8, Jogmaya Temple, Mehruali
108	St. John's Church Complex	Mehrauli
107	Mosque of Quazian	Near Mehrauli
100	Pry. Health Centre	Mehruali
110	MCD House Tex House and	Ward – I
110	Vocational Training Centre	
	Wall Mosque	Mehrauli
112	Gateway	1081 Ward-I, Mehrauli
112	Residence	1081 Ward-I, Mehrauli
4	Original Gateway of Dargah Sharif	Ward-I, Mehrauli
115	Noori Masjid	965 1081 Ward-7, Mehrauli
116	Dilkhusha Mosque	Mehrauli
117	Residence	324 Ward-4, Mehrauli
118	Residence	299 Ward-4, Mehrauli
119	Residence	300 Ward-4, Mehrauli
120	Residence	292 Ward-4, Mehrauli
2	Residence Street	431-436 Ward-3 Mehrauli
122	Residence	260 Ward-2 Mehrauli
123	Residence Gateway of Mohalla	450 Ward-43 Mehrauli
124	Residence	341 Ward-4 Mehrauli
125	Residence	254 Ward-4 Mehrauli
126	Residence	359 Ward-4 Mehrauli
127	Residence	535 Ward-5 Mehrauli

Sr No.	Name of Monuments/ Sites	Location				
128	Chowk	Ward-5, Mehrauli				
129	Residence	554, Ward-5, Mehrauli				
130	Residence	646, Ward-5, Mehrauli				
131	Residence	515, Ward-5, Mehrauli				
132	Shops-Cum-Residence	494, Ward-6, Mehrauli				
133	Gateway 936	Ward-7, Mehrauli				
134	Residence	435, Ward-6, Mehrauli				
135	Commercial-Cum-Residential Shreet	819-828, 841, Ward-6, Mehrauli				
136	Hazi Jamal-Ud-Din building	877, Ward-6, Mehrauli				
130	Hijron Ka Khangah	Ward-6, Mehrauli				
138	Shop-cum-Residence 848	Ward-8, Mehrauli				
139	Veterinary Clinic	882, Ward-6, Mehrauli				
140	Tomb	Near 12-B/1, Mehrauli				
4	Dargah of Hazrat Shikh Abdul Haq Muhaddis Dahivi	Mehrauli				
142	Dalan Adjacent to Grave of Sayyid Niyaz Muhammad	Mehrauli				
143	Naalbandon-ki-Masjid	Mehrauli				
144	Saral of Shalkh Inayatullah	893, Ward-8, Mehrauli				
145	Tomb	892, Ward-8, Mehrauli				
146	Hauz-i-Shamsi	Ward-8, Mehrauli				
147	Two Mosques	Ward-8, Mehrauli				
148	Tomb	Ward-8, Mehrauli				
149	Auliya Masjid	Ward-8, Mehrauli				
150	Mosque of Maulana Jamali	Ward-8, Mehrauli				
151	Mosque & Tomb	Ward-8, Mehrauli				
152	Mosque	Ward-8, Mehrauli				
153	Mosque	Ward-8, Mehrauli				
154	Tomb & Mosque of Makhdum Samauddin	Ward-8, Mehrauli				
155	Gateqay / Tomb	Near gate of Dargah of Qutub				
		Sahib,Mehrauli				
156	Northern Gateqay of Dargah of Qutub Sahib	Mehrauli				
157	Dargah & Mazar ofvShaika Baba	Mehrauli				
158	Gateqay of Maulana Fakhruddin	Mehrauli				
159	Residence Dargah of Qutub Sahib	Dargah of Qutub Sahib, Mehrauli				
160	Mosque Dargah of Qutub Sahib	Dargah of Qutub Sahib, Mehrauli				
161	Grave & Mosque of Motamad Khan	Dargah of Qutub Sahib, Mehrauli				
162	Tomb of Maulana Fakhruddin	Dargah of Qutub Sahib, Mehrauli				
163	First Gateqay of Farrukhsiyar	Dargah of Qutub Sahib, Mehrauli				
164	Inner Gateqay of Farrukhsiyar	Dargah of Qutub Sahib, Mehrauli				
165	Dargah of Khawaja Qutubuddin Bakhtiar Kaki	Dargah of Qutub Sahib, Mehrauli				
166	Tomb of Khwaja Abdul Asis Bastami	Dargah of Qutub Sahib, Mehrauli				
167	Mazar of Hazrat Quazi Hameeduddin Nagauri	Dargah of Qutub Sahib, Mehrauli				
168	Mosque & Grave of Zabite Khan	Dargah of Qutub Sahib, Mehrauli				
169	Mosque of Qutub Sahib	Dargah of Qutub Sahib, Mehrauli				
170	Haoli of Qutab Sahib	Dargah of Qutub Sahib, Mehrauli				
171	Majlis Khana	Dargah of Qutub Sahib, Mehrauli				

Sr No.	Name of Monuments/ Sites	Location			
172	Graveyard Dargah of Qutub Sahib	Dargah of Qutub Sahib, Mehrauli			
173	Gateway Dargah of Qutub Sahib	Dargah of Qutub Sahib, Mehrauli			
174	Grave of Murad Bakht	Dargah of Qutub Sahib, Mehrauli			
175	Tomb	Dargah of Qutub Sahib, Mehrauli			
176	Entrance Gategay	Dargah of Qutub Sahib, Mehrauli			
177	Gateway	Dargah of Qutub Sahib, Mehrauli			
178	Walled Garden	Ward-8, Mehrauli			
179	Tomb Enclosure	Ward-7, Mehrauli			
180	Tomb	Ward-7, Mehrauli			
181	Tomb of Shaikh Sulaiman	Ward-7, Mehrauli			
182	Tomb	Ward-7, Mehrauli			
183	Gateway	Ward-7, Mehrauli			
184	Gateway	1003Ward-7, Mehrauli			
185	Metcalfe's Boathouse	DDA Park, Mehrauli			
186	Tomb	DDA Park, Mehrauli			
187	Tomb	DDA Park, Mehrauli			
188	Mosque	DDA Park, Mehrauli			
189	Mosque	DDA Park, Mehrauli			
190	Walled Enclosure	DDA Park, Mehrauli			
191	Two Arched Dalans	DDA Park, Mehrauli			
192	Mosque	DDA Park, Mehrauli			
193	Mosque	DDA Park, Mehrauli			
194	Mosque DDA Park, Mehrauli				
195	Mosque DDA Park, Mehrauli DDA Park, Mehrauli				
196	Mosque	DDA Park, Mehrauli			
197	Enclosure	DDA Park, Mehrauli			
198	Canopy	DDA Park, Mehrauli			
199	Walled Mosque	DDA Park, Mehrauli			
200	Ruins	Balban's Tomb,Mehrauli			
201	Tomb	DDA Park, Mehrauli			
202	Dalan	DDA Park, Mehrauli			
203	Tomb Enclosure	DDA Park, Mehrauli			
204	Tomb of Khan Shahid	DDA Park, Mehrauli			
205	Stables	DDA Park, Mehrauli			
206	Mosque	DDA Park, Mehrauli			
207	Arched Dalan	DDA Park, Mehrauli			
208	Tomb	DDA Park, Mehrauli			
209	Mosque of Maulana Majduddin	DDA Park, Mehrauli			
210	Guard Houses	DDA Park, Mehrauli			
211	Domed Building	DDA Park, Mehrauli			
212	Ashoka Mission	DDA Park, Mehrauli			
213	Baghichi Ki Masjid	DDA Park, Mehrauli			
214	Mosque	Ladha Sarai, Mehrauli			
215	Plinth of Wall Mosque	DDA Park, Mehrauli			

Sr No.	Name of Monuments/ Sites	Location			
217	Gateway Bordering Competent Auto-				
217	moblies Workshop				
218	Mosque & Domed Building	Near the entrance of DDA Picnic Huts, Mehrauli			
219	Mosque	Ward-8, Mehrauli			
220	Chihaltan Chihalman	DDA Park, Mehrauli			
221	Tomb	DDA Park, Mehrauli			
222	Sohan Burj	DDA Park, Mehrauli			
223	Mosque & Domed Gateway DDA Park, Mehrauli				
223	Mosque	DDA Park, Mehrauli			
225	Idgah	Mehrauli			
225	Tomb				
	Tomb of Shaikh Shihabuddin	Rear of Idgah, Mehrauli			
227		Near Idgah, Mehrauli			
228	Mosque	At the intersection of MB Road & Aurobindo Marg			
229	Metcalfe's Folly 3	Mehrauli, Mahipal Pur Road			
230	Baoli	DDA Park Behind Ahinsa Sthal, Mahipalpur			
231	Dadabari Jain Mandir	Mehrauli			
232	Saubate Tomb	Kishangarh Pahari, Mehrauli			
233	Mosque	Kishangarh Pahari, Mehrauli			
234	Wall Mosque	Kishangarh Pahari, Mehrauli			
235	Embankment	Kamal Nath's Farm, Sultanpur			
236	Baoli	Ward-8, Mehrauli			
237	Unnamed	DDA Park, Mehrauli			
238	Unknown Structure	DDA Park, Mehrauli			
239	Building	DDA Park, Mehrauli			
(C) 20	NE-F (GRADE-III)				
	Tomb	Rao Tula Ram Marg			
2	Mosque	South of DTC Depot, Vasant Vihar			
3	Gateway	Sector-3, R.K. Puram			
4	Tomb	Sector-3, R.K. Puram			
5	Tomb	Adjoining Tin Burji, Mohammadpur Village			
6	Well	HumayunpurVillage			
7	Munda Gumbad	Distt. Park, Hauz Khas			
8	Well	F-Block, Green Park			
9	Structure (Unknown)	West of Aurobindo Market, Green Park			
10	Bridge	South West of Entrance to Sirifort Residential Complex			
	Building (Unknown)	East of Moth Ki Masjid,Village Masjid Moth			
12	Tomb	Near L.S.R. College			
13	Gateway	Lala Lajpat Rai Marg			
14	Ruins	MahipalpurVill			
15	Ruins	Vasant Kunj			
16	Gateway	Adhchini Vill			
17	Wall Mosque	Lal Gumbad Complex, Malviya Nagar			
18	Wall Mosque	Lal Gumbad Complex, Malviya Nagar			

Sr No.	Name of Monuments/ Sites	Location
19	Wall Mosque	Lal Gumbad Complex, Malviya Nagar
20	Tomb	Sheikh Sarai, Phase-I
21	Mosque	Sheikh Sarai, Phase-I
22	Tomb	Sheikh Sarai, Phase-I
23	Majlis Khana	Sheikh Sarai, Phase-I
24	An Enclosure	Chirag Delhi
25	Majlis Khana	Chirag Delhi
26	Grave Enclosure	Chirag Delhi
27	Gateway	Chirag Delhi
28	Turret	Near H. No.344, Chirag Delhi
29	Residence	On the main Central Street Saidul Ajaib
		Village
30	Plinth of Mosque	Saidul Ajaib Village
31	Plinth and Well	Taughlaqabad Fort
32	Priest's Residence	Temple of Jog Maya Ward-I, Mehrauli
33	Temple of Jog Maya	Taughlaqabad Fort
34	Residence	6653, Ward-I, Mehrauli
35	Prachin Sidh Shri Hanuman Mandir	Mehrauli
36	Residence	994, Ward-7, Mehrauli
37	Well	Ward-4,Mehrauli
38	Residence	445, Ward-3, Mehrauli
39	Residence	667, Ward-I, Mehrauli
40	Chaupal	Ward-6,Mehrauli
41	Sarai Wali Masjid	Ward-7,Mehrauli
42	Shops Cum Residence	796, Mehrauli-6, Mehrauli
43	Gateway Leading to Residential Cluster	802, Ward-6, Mehrauli
44	Residence	813, Ward-6, Mehrauli
45	Residence	Behind 877, Ward-7, Mehrauli
46	Gateway	Ward-6, Mehrauli
47	Kali Chand Building	895, Ward-8, Mehrauli
48	Mosque	Ward-6, Mehrauli
49	Godown	Ward-6, Mehrauli
50	Pankhe Wali Mosque	DDA Park, Mehrauli
51	Gultashi Wali Masjid	Dargah of Qutub Sahib, Mehrauli
52	House of Mirza Babar	Ward-8,Mehrauli
53	Gateposts	DDA Park, Mehrauli
54	Well	DDA Park, Mehrauli
55	Well	DDA Park, Mehrauli
56	Arched Dalan	DDA Park, Mehrauli
57	Wall Mosque	DDA Park, Mehrauli
58	Tomb	DDA Park, Mehrauli
59	Wall	DDA Park, Mehrauli
60	Tomb	DDA Park, Mehrauli
61	Mosque	DDA Park, Mehrauli
62	Enclosure	DDA Park, Mehrauli
63	Plinth of Mosque	DDA Park, Mehrauli

Sr No.	Name of Monuments/ Sites	Location		
64	Platform	East of Tomb of Shaikh Shihabuddin Mehrauli		
65	Chillagah	Mehrauli		
66	Ruin of Arch	Andheria Mode, Mehrauli		
67	Enclosure Walls	Kishangarh Pahari Mehrauli		
68	Gateway	Kishangarh Pahari Mehrauli		
69	Enclosure	Kishangarh Pahari Mehrauli		
70	Ruins	Kishangarh Pahari Mehrauli		
5(A) Z0	ONE –G(GRADE-I)			
	Tomb of Rana Sahib	East of Najafgarh		
)	Minar	Hastsal Village, West of Vikaspuri & North of Uttam Naga		
6(B) ZQ	ONE –G(GRADE-II)			
	Delhi Gate, Najafgarh	Najafgarh		
2	Residential Cum Commercial	Najafgarh Main Street , West of Delhi Gate		
3	Residential Cum Commercial	Najafgarh		
, 1	Dharmshala	Near Temple Chowk, Najafgarh		
5	Residence	Najafgarh Adj. to Arya Smaj Mandir		
<u> </u>	Well	Police Station, Najafgarh		
7	Mosque	Police Station, Compound, Najafgarh		
3	Haveli	Mitraon Village, West of Najafgarh		
)	Domed Chattri	Mitraon Village, West of Najafgarh		
0	Samadhi of Mitra Sen	Mitraon Village, West of Najafgarh		
	Temple	Mitraon Village, West of Najafgarh		
2	Haveli	Mitraon Village, West of Najafgarh		
3	Dalan	Main Highway, Mitraon Village		
4	Hati Khans	Hastsal Village		
5	Dalans	Hastsal Village		
16	Residence	Pahladpur Village, Palam Road Near Air Force Museum		
17	Residence	Pahladpur Village, Palam Road		
8	Residence	Residence Pahladpur Village, Palam Road		
19	Tomb of Sohel	Adjacent IG International Airport		
20	Gateway	Mehram Nagar, Opp-IG Airport, Domestic Terminal		
21	Mosque	Mehram Nagar, Opp-IG Airport, Domestic Terminal		
22	Eastern Gateqway	Mehram Nagar, Opp-IG Airport, Domestic Terminal		
23	Enclosure Walls	Mehram Nagar, Opp-IG Airport, Domestic Terminal		
24	Garden of Mehram Kahan	North of Mehram Nagar		
	ONE-G (GRADE-III)			
	Jami Mosque	Najafgarh		
2	Ruins of Haveli	Mitraon Village, West of Najafgarh		
3	Katra	North of Mehram Nagar		
	ONE-H (GRADE - II)			
	Well	District Park Adj. to Police Station, Shalimar Bagh		
2	Well	Swami Narayan Road, Shastri Nagar		
3	Police	New Clothing Depot Shahjada Bagh, Old Rohtak Road		
	ONE - H (GRADE-III)			
	Ruins	Shakurpur		

ANNEXURE - B					
DELETED LIST OF HERITAGE BUILDING IN MCD ARE					
Sr No.	Sr No. Name of Monuments/ Sites				
1	Civil Lin				

ANN	ANNEXURE - C								
List of	List of six heritage building in MCD Area regarding which requisite in information is being provided by								
MCD	to Heritage Conservation Con	nmittee							
Sr	r Name of Monuments/ Locatiion Zone and								
No.	Sites		Grade						
	Shivalays	515, Katra Neel, Chandni Chowk	AII						
2	Residence 649	Katra Neel, Chandni Chowk	AII						
3	Residence 2942	4 Netaji Subhash Marg, Daryaganj,	AII						
4	Residence & Commercial	AIII							
5	Chaupal	FII							
6	Mosque	FII							

EA on nes C-III

9.3 NDMC Notified Heritage List

Sr No.	Name of Monuments/ Sites	Location			
Ι.	Safdaijung's Tomb	West of Crossing of Aurobindo Marg andLo-			
		dhi Road			
2.	Jantar-Mantar	Parliament Street			
3.	India Gate	LBZ, Central Vista			
4.	India Gate Canopy	LBZ, Central Vista			
5.'	Building within the President Estate	President Estate			
6.	Jaipur Column	Infront of Rashtrapati Bhawan			
7.	North Block and South Biock -	LBZ, Central Vista			
8.	Parliament Hous e and Campus	LBZ, Central Vista			
9.	Central Vista Precincts	LBZ, Central Vista at Rajpath			
10.	Hyderabad House and Campus	Near India Gate Circle			
.	Baroda House and Campus	Near India Gate Circle			
12.	Dominion Columns	Near South Block			
13.	National Archives and Campus	Janpath			
4.	Cathedral Church of Redemption and Campus	Church Road			
15.	Shikargah	Teen Murti House			
16.	Lai Bangla-I	Delhi Golf Club			
17.	Mosque	Safdarjung's Tomb			
18.	Tomb of MuhammadShah Sayyid	Lodhi Gardens			
19.	Bara Gumbad	Loclhi Gardens			
20.	Mosque	Lodhi Gardens			
21	Arched Building	Lodhi Gardens			
22.	Shish Gumbad	Lodhi Gardens			
23.	Tomb of Sikander Lodi	Lodhi Gardens			
24.	Athpula	Lodhi Gardens			
25.	Agrasen ki Baoh	Haily Road			
26.	Khairul Manzil Masjid	Subramanya Bnarti Marg, Mathura Road			
27.	Lai Darwaza	Mathura Road, Opp.Zoo Entry			
28.	LalBangla-U	Delhi Golf Club			
29.	Tomb of Najaf Khan	W. of Lodi Colony			
30.	Mosque	Haily Rd ad			
31.	Tomb	National Stadium, Opp. High Court			
32	Barah Khamba	Delhi Golf Club			
33	Tomb of Sayvid Abid	Delhi Golf Course. Opp. Kaka Nagar			
34.	Tomb (Early Mughal)	Delhi Golf Club			
35.	Tomb (Late Mughal)	Delhi Golf Club			
36.	Gandhi sadan smriti'	Tees January Marg			
37.	Mir Taqi's Tomb	Delhi Golf Course, Opp.Kaka Nagar			
38.	Vaulted Tomb	Delhi Golf Course, Opp. Kaka Nagar			
39.	Teen Murti Statues	Opp. JawaharLal Memorial. Teen Murti Marg			
40.	Mosque	South of Central Visita in the green area ad-			
		joining Rajpath			
41.	Mosque	Kaka Nagar			
42.	Teen Murti House-	Teen. Murti Marg			
43. '	Free Church and Campus	Parliament Street			
44.	Sacred Heart Cathedral	Ashoka Place			

Sr No.	Name of Monuments/ Sites	Location
45.	Darya Khan LohanfsTomb	EastKidwai Nagar
46.	Boh Bhatyari Ka Mahal	Link Road
47.	Bistadan Mahal	Southern Ridge, SardarPatel Marg
48.	Well	Outside East WallSafdarjung Tomb
49.	Temple	Jantar Mantar
50.	Dargah	West of Mathura Road.South ofN.S.C.
51.	Turret	Lodhi Gardens
52.	Shanti Patii Vista	Diplomatic Enclave atChanakyapuri
GRAD	E-II	
	Gol DakKhana	BabaKharak SinghMarg
2	Central Telegraph Office (Eastern Court)	Janpath
3.	Jaipur House	Near India Gate Circle
4.	Bikaner House	Near India Gate Circle
5.	Western Court and Campus	Janpath
6.	All India Radio Buildingand Campus	Sans ad Marg
7.	Tomb	East of N. Stadiumnear Gate No. 5
8.	N.P. Boys S. S. School and Campus	Mandir Marg
9.	Embankment	Talkatora Garden
10.	Mosque	Lodhi Gardens
.	Mosque and Campus	Adjacent to Eastern Entrances of Karbala
		Ground
2.	Bridge	Kama! Ataturk Road near R.C. Club
12.	Pedestrian Bridge	Over Drain Kamal Ataturk Road
13.	Gale Way	Punchkuin Road
15.	Mosque	Dargali Camp, Punchkuin Road
15.	Baghwali Masjicl andCampus	South end of PandaraRoad
17.	Karbala and Campus	JorBagh
17.	Grave Enclosure and Campus	KakaNagar Adjacent to NDMC Primary
10.	Grave Enclosure and Campus	School
19.	Mosque and Campus	Delhi Golf Club
20.	Tomb and Campus	East of Hotel Oberoi
20.	Mosque and Campus	R.K Ashram Road
21.		
	Mosque and Campus	Race Course
23.	Gate Way and Campus	Dargali of ShahiMardan, B.K DuttColony
24.	Travancore House and Campus	KG. Marg
25.	Kashmir House and Campus	RajajiMarg
26.	Lady Hardinge MedicalCollege and Campus	Shaheed Bhagat SinghMarg
27.	Kerala House and Campus	Jantar-Mantar Road
28.	Bahawaipur House and Campus	SikandaraRoad
29.	Faridkot House and Campus	Copernicus Marg
30.	National Stadium and Campus	LBZ Central Vista
31.	Indira Gandhi Memorial	Safdaijung Road
32.	Darblianga House 'andCampus	7, Man Singh Road.
33.	Kapurthala House andCampus	3, Man Singh Road
34.	J&K House and Campus	PrithviRaj Road
35.	Gymkhana Club andCampus	Between RC Road &Safdaijung Road

Sr No.	Name of Monuments/ Sites	Location
36.	Laxmi Narain Temple(Birla Mandir) and Cam-	Mandir Marg
	pus	
37.	St. Columba's School and Campus	Ashoka Place
38.	Regal Rivoli Buildings	Outer Circle C.P.
39.	ECS House	CP.
40.	Scindia House	Outer Circle C.P.
41.	Chota Jain Mandir	Jain Mandir Lane
42.	Qadam Sharif	Dargah Shahi Mardan,B.K. Dutt Colony
43.	Tomb of Arif Ali Shah	Dargali Shahi Mardan,B.K Dutt Colony
44.	Dargah of Hasan Rasul Numa	Punchkuin Road
45.	Memorial Canopy	LHMC
46.	Jain Happy School	Jain Mandir Road
47.	Gateway Lai Bangla	Delhi Golf Club
48.	ConnaughtPlace/Connaught Circus including	CP.
	Middle Circle	
49.	Gateway of Building	Rear side Imperial Hotel& Jantar Mantar Lane
50.	Gol Market	SBSMarg C.P.
51.	Convent of Jesus & Mary School and Campus	Bangla Sahib Road
.52.	Naval Officers' Messand Campus	Shahjahan Road
53.	Jaisailmer House andCampus	Man Singh Road
54.	Patiala House andCampus	North-West India Gate
55.	Tehri-Garhwal Houseand Campus	5, Bhagwan Dass Road
56.	Embassy of Nepal andCampus	Barahkhamba Road
57.	Lady Irwin College andCampus	SikandraRoad
58.	Lady Irwin Sr. S. Schooland Campus	Canning Road
59.	Hungarian CulturalCentre and Campus	Janpath & Tees January Marg
60.	Sujan Singh Park andCampus	Subramanya BhartiMarg
61.	St. Thomas School	Mandir Marg
62.	Majlis Khana andCampus	B.K Dutt Colony
63.	Bibi Ka Rauza andCampus	B.K Dutt Colony-
64.	Bara Jain. Mandir andCampus	Jain Mandir Road
	1	1

9.4 The Ancient Monuments and Archaeological Sites and Remains Act, 1958 (24 of 1958) as amended by The Ancient Monuments and Archaeological Sites and Remains (Amendment and Validation) Act, 2010(10 of 2010)

Some of the important aspects are highlighted as below:

3. Insertion of new section 4A.—After section 4 of the principal Act, the following section shall be inserted, namely:

"4A. Categorisation and classification in respect of ancient monuments or archaeological sites and remains declared as of national importance under sections 3 and 4.-(1) The Central Government shall, on the recommendation of the Authority, prescribe categories in respect of ancient monuments or archaeological sites and remains declared as of national importance under sections 3 and 4, and while prescribing such categories it shall have regard to the historical, archaeological and architectural value and such other factors as may be relevant for the purpose of such categorisation.

(2) The Central Government shall, on the recommendation of the Authority, classify all the ancient monuments or archaeological sites and remains declared as of national importance under sections 3 and 4, in accordance with the categories prescribed under sub-section (1) and thereafter make the same available to the public and exhibit the same on its website and also in such other manner as it may deem fit."

4. Insertion of new section 20A.—On and from the 16th day of June, 1992, after section 20 of the principal Act, the following section shall be inserted and shall be deemed to have been inserted, namely:-

"PROHIBITED AND REGULATED AREAS

20A. Declaration of prohibited area and carrying out public work or other works in prohibited area.—Every area, beginning at the limit of the protected area or the protected monument, as the case may be, and extending to a distance of one hundred metres in all directions shall be the prohibited area in respect of such protected area or protected monument:

Provided that the Central Government may, on the recommendation of the Authority, by notification in the Official Gazette, specify an area more than one hundred metres to be the prohibited area having regard to the classification of any protected monument or protected area, as the case may be, under section 4A.

(2) Save as otherwise provided in section 20C, no person, other than an archaeological officer, shall carry out any construction in any prohibited area.

(3) In a case where the Central Government or the Director-General, as the case may be, is satisfied that—

(a) it is necessary or expedient for carrying out such public work or any project essential to the public; or

(b) such other work or project, in its opinion; shall not have any substantial adverse impact on the preservation, safety, security of, or, access to, the monument or its immediate surrounding, it or he may,

COMPREHENSIVE HERITAGE MASTER PLAN

notwithstanding anything contained in subsection (2), in exceptional cases and having regard to the public interest, by order and for reasons to be recorded in writing, permit, such public work or project essential the public or other constructions, to be carried out in a prohibited area:

Provided that any area near any protected monument or its adjoining area declared, during the period beginning on or after the 16th day of June, 1992 but ending before the date on which the Ancient Monuments and Archaeological Sites and Remains (Amendment and Validation) Bill, 2010, receives the assent of the President, as a prohibited area in respect of such protected monument, shall be deemed to be the prohibited area declared in respect of that protected monument in accordance with the provisions of this Act and any permission or licence granted by the Central Government or the Director-General, as the case may be, for the construction within the prohibited area on the basis of the recommendation of the Expert Advisory Committee, shall be deemed to have been validly granted in accordance with the provisions of this Act, as if this section had been in force at all material times:

Provided further that nothing contained in the first proviso shall apply to any permission granted, subsequent to the completion of construction or reconstruction of any building or structure in any prohibited area in pursuance of the notification of the Government of India in the Department of Culture (Archaeological Survey of India) number S.O. 1764, dated the 16th June, 1992 issued under rule 34 of the Ancient Monuments and Archaeological Sites and Remains Rules, 1959, or, without having obtained the recommendations of the Committee constituted in pursuance of the order of the Government of India number 24/22/2006-M, dated the 20th July, 2006 (subsequently referred to as the Expert Advisory Committee in orders dated the 27th August, 2008 and the 5th May, 2009)."

5. Amendment of section 20A.—In section 20A of the principal Act (as so inserted b section 4 of this Act), after sub-section (3), the following sub-section shall be inserted, namely:—

"(4) No permission, referred to in sub-section (3), including carrying out any public work or project essential to the public or other constructions, shall be granted in any prohibited area on and after the date on which the Ancient Monuments and Archaeological Sites and Remains (Amendment and Validation) Bill, 2010 receives the assent of the President."

6. Insertion of new section 20B.—On and from the 16th day of June, 1992, after section 20A of the principal Act, the following section shall be inserted and shall be deemed to have been inserted, namely:—

"20B. Declaration of regulated area in respect of every protected monument.—Every area, beginning at the limit of prohibited area in respect of every ancient monument and archaeological site and remains, declared as of national importance under sections 3 and 4 and extending to a distance of two hundred metres in all directions shall be the regulated area in respect of every ancient monument and archaeological site and remains:

Provided that the Central Government may, by notification in the Official Gazette, specify an area more than two hundred metres to be the regulated area having regard to the classification of any protected monument or protected area, as the case may be, under section 4A:

Provided further that any area near any protected monument or its adjoining area declared, during the period beginning on or after the 6th day of June, 1992 but ending before the date on which the Ancient Monuments and Archaeological Sites and Remains (Amendment and Validation) Bill, 2010, receives the assent of the President, as a regulated area in respect of such protected monument, shall be deemed to be the regulated area declared in respect of that protected monument in accordance with the provisions of this Act and any permission or licence granted for construction in such regulated area shall, be deemed to have been validly granted in accordance with the provisions of this Act, as if this section had been in force at all material times.".

7. Insertion of new sections ZOC, 20D, 20E, 20F, 20G. 20H, 20-I, 20J, 20K, 20L, 20M, 20N, 20-O, 20P and 22Q.—After section 20B of the principal Act (as so inserted by section 6 of this Act) the fallowing sections shall be inserted, namely:—

"20C. Application for repair or renovation in prohibited area, or construction or reconstruction or repair or renovation in regulated area.—(1) Any person, who owns any building or structure, which existed in a prohibited area before the 16th day of June, 1992, or, which had been subsequently constructed with the approval of the Director-General and desires to carry out any repair or renovation of such building or structure, may make an application to the competent authority for carrying out such repair or renovation as the case may be.

(2) Any person, who owns or possesses any building or structure or land in any regulated area, and desires to carry out any construction or re-construction or repair or renovation of such building or structure on such land, as the case may be, may make an application to the competent authority for carrying out construction or re-construction or repair or renovation, as the case may be.

GRANT OF PERMISSION BY COMPETENT AUTHORITY

20D, Grant of permission by competent authority within regulated area—(1) Every application for grant of permission under section 20C of this Act shall be made to the competent authority in such manner as may be prescribed.

(2) The competent authority shall, within fifteen days of the receipt of the application, forward the same to the Authority to consider and intimate impact of such construction (including the impact of large-scale development project, public project and project essential to the public) having regard to the heritage byelaws relating to the concerned protected monument or protected area, as the case may be: Provided that the Central Government may prescribe the category of applications in respect of which the permission may be granted under this subsection and the application which shall be referred to the Authority for its recommendations.

(3) The Authority shall, within two months from the date of receipt of application under sub-section (2), intimate to the competent authority impact of such construction (including the impact of large-scale development project, public project and project essential to the public).

(4) The competent authority shall, within one month of the receipt of intimation from the Authority under sub-section (3), either grant permission or refuse the same as so recommended by the Authority.

(5) The recommendations of the Authority shall be final. (6) In case the competent authority refuses to grant permission under this section, it shall, by order in writing, after giving an opportunity to the concerned person, intimate such refusal within three months from the date of receipt of the application to the applicant, the Central Government and the Authority

(7) If the competent authority, after grant of the permission under sub-section (4) and during the carrying out of the repair or renovation work or reconstruction of building or construction referred to in that sub-section, is of the opinion (on the basis of material in his possession or otherwise) that such repair or renovation work or reconstruction of building or construction is likely to have an adverse impact on the preservation, safety, security or access to the monument considerably, it may refer the same to the Authority for its recommendations and if so recommended, withdraw the permission granted under sub-section (4) if so required:

Provided that the competent authority may, in exceptional cases, with the approval of the Authority grant permission to the applicant referred to in subsection (2) of section 20C until the heritage bye-laws have been prepared under sub-section (1) of section 20E and published under sub-section (7) of that section.

(8) The Central Government, or the Director-General, as the case may be, shall exhibit, on their website, all the permissions granted or refused under this Act. 20E. Heritage bye-laws.- (1) The competent authority, in consultation with Indian National Trust for Arts and Cultural Heritage, being a trust registered under the Indian Trusts Act, 1882 (2 of 1882) or such other expert heritage bodies as may be notified by the Central Government, shall prepare heritage bye-laws in respect of each protected monument and protected area.

(2) The heritage bye-laws referred to in sub-section (1) shall, in addition to such matters as may be prescribed, include matters relating to heritage controls such as elevations, facades, drainage systems, roads and service infrastructure (including electric poles, water and sewer pipelines).

(3) The Central Government shall, by rules, specify the manner of preparation of detailed site plans in respect of each protected area or protected monument or prohibited area or regulated area, the time within which such heritage bye-laws shall be prepared and particulars to be included in each such heritage byelaws.

(4) The competent authority for the purpose of preparation of detailed site plans and heritage bye-laws may appoint such number of experts or consultants as it may deem fit.

(5) A copy of each of the heritage bye-laws prepared under sub-section (1) shall be forwarded to the Authority for its approval.

(6) A copy of the heritage bye-laws as approved by the Authority under subsection (5) shall be laid before each House of Parliament.

(7) Each heritage bye-laws shall, be made available by the competent authority to the public, by exhibiting the same on its website and also in such other manner as it may deem fit, immediately after laying the same before each House of Parliament.

MISCELLANEOUS

35. Ancient monuments, etc., which have ceased to be of national importance.---If the Central Govern-ment is of opinion that any ancient and historical monument or archaeological site and remains declared to be of national importance by or under this Act has ceased to be of national importance, it may, by notification in the Official Gazette, declare that the ancient and historical monument or archaeological site and remains, as the case may be, has ceased to be of national importance for the purposes of this Act.

2[35A. Obligation to survey the protected prohibited area and regulated areas.—(1) The Director-General shall, within such time as may be specified by the Central Government, conduct a survey or cause survey to be conducted in respect of all prohibited areas and regulated areas for the purpose of detailed site plans.

(2) A report in respect of such survey referred to in sub-section (1) shall be forwarded to the Central Government and to the Authority.

2[35B. Identification of un-authorized constructions on or after 16th June, 1992.—(1) The Director-General shall, within such time as may be specified by the Central Government, identify or cause to be identified, all constructions (of whatever nature) made on and after the 16th day of June, 1992 in all prohibited areas and regulated areas and, thereafter, submit from time to time a report in respect thereof to the Central Government.

(2) The Director-General shall, for the purposes of sub-section (1), have the power to call for information from the local bodies and other authorities.]

Refer The Ancient Monuments and Archaeological Sites and Remains Act, 1958 (24 of 1958) as amended by The Ancient Monuments and Archaeological Sites and Remains (Amendment and Validation) Act, 2010(10 of 2010) for further detailed information.

and Remains			Historical Monuments and Archaeological Sites		(i)	ess than one such port
and Kemains					(1)	quired fo
	DEPAR	IMENIC	OF LAW, JUSTICE AND LEGISLATIVE AFFAIRS			it; and
			NOTIFICATION		(ii)	the mear
			Delhi, the 7th September, 2005		(")	area;
()			ng Act of legislative Assembly of the National Capital	(c)	"Dire	ector'' means
,			of the President of India on the 11th August, 2005 and is hereby	(C)		t of National
published for gener						er authorized
THE DELHI	ANCIENT	AND HI	STORICAL MONUMENTS AND ARCHAEOLOGICAL SITES			erform all or
			AND REMAINS ACT, 2004			r under this A
/ A			(Delhi Act 9 of 2005)	(d)	,	/ernment'' m
(As passed t	by the Legi	slative As	sembly of the National Capital Territory of Delhi on the 16th			tal Territory (
A A	C		December, 2004.)			and designat
-	-		of Ancient and Historical Monuments and Archaeological		tion	
			clared to be of national importance and for the regulation of			Il authority'' r
	0	ites other	r than those declared to be of national importance in the National	(e)		Delhi Munic
Capital Territory of						Delhi Develo
Be it enacted by the Legislative Assembly of the National Capital Territory of Delhi in the Fiftyfifth				blished under		
Year of the Republi	c of India a	as follows:				(Delhi Act)
			CHAPTER-I	(f)		ntain'' with it
			PRELIMINARY	(0)		des fencing, c
Short title, extent	Ι.	(1)	This Act may be called the Delhi Ancient and Historical Monu			ected monur
and commenceme	nt.		ments and Archaeological Sites and Remains Act, 2004.			ssary for the
		(2)	It extends to the whole of the National Capital Territory of Delhi.			securing co
		(3)	It shall come into force on such date as the Government may, by	(g)		-living'' used
			notification in the official Gazette, appoint.	(g)		ument or site
Definitions.	2.		In this Act, unless the context otherwise requires -			l ceremony, i
Deminicions.	۷.	(a)	"ancient monument" means any structure, erection or monu			,
		(a)	ment, or any tumulus or place of interment, or any cave, rock-	(b)		as a protecte ner'' includes
			sculpture, inscription or monolith, which is of historical, archaeo	(h)		
			logical or artistic interest and which has been in existence for not		(i)	a joint ov behalf of
			less than one hundred years, and includes -			
			(i) the remains of an ancient monument;		(ii)	sors in-ti
			(i) the site of an ancient monument;		(ii)	a manage
			(ii) such portion of land adjoining the site of an ancient			entrusted
			monument as may be required for fencing or covering in			ment or
			or otherwise preserving such ancient monument; and	(i)	"pro	ager or t
				(i) (i)	·	scribed" mea
			 (iv) the means of access to, and convenient inspection of, an ancient monument; 	(j)		tected area"
		(b)	"archaeological site and remains" means any area which contains	(1.)		clared to be
		(0)	or is reasonably believed to contain ruins or relics of historical	(k)		tected monu
				<i>/</i> *		protected m
			or archaeological importance which have been in existence for	(I)	una	uthorized or

ne hundred years and includes ortion of land adjoining the area as may be re for fencing or covering in or otherwise preserving

ans of access to, and convenient inspection of, the

ns the Director of Archaeology of the Govern al Capital Territory of Delhi and includes any other ed by the Government to exercise the powers and or any of the functions of the Director prescribed is Act;

means the Lieutenant Governor of the National of Delhi appointed by the President under article ated as such under article 239AA of the Constitu

" means the Municipal Corporation of Delhi, the nicipal Council, the Delhi Cantonment Board and lopment Authority and includes a Gaon Panchayat er section 151 of the Delhi Land Reforms Act, t 8 of 1954);

its grammatical variations and cognate expressions, covering in, repairing, restoring and cleaning of a ument and the doing of any act which may be ne purpose of maintaining a protected monument onvenient access thereto;

d in relation to a monument or site means a ite which is not being used for any religious or y, rite, worship or prayer at the time of its declara tted monument or site;

es -

owner vested with powers of management on of himself and other joint owners and the succes title of any such owner; and

ger or trustee, not being the owner, who has been ed with the custody and management of a monu r site and the successor-in-office of any such man trustee;

eans prescribed by the rules made under this Act; "means any archaeological site and remains which e a protected area under this Act;

nument'' means a monument which is declared to monument under this Act;

occupation" means the occupation by any per

			of the monument or archaeological site and remains without authority				may, by issuing a
			uch occupation, and includes the continuance in occupation				the guardianship
		,	ny person of the monument or archaeological site and remains after			(3)	The owner of ar
			uthority under which he was allowed to occupy the premises has				constitute the D
		expir	red or has been terminated for any reason whatsoever.				Director may, wi
Application of	3.		Nothing in this Act shall apply to protected areas and protected				guardianship.
the Act.			monuments as defined in clauses (i) and (j) respectively of sec			(4)	When the Direc
			tion 2 of the Ancient Monuments and Archaeological Sites and				monument unde
			Remains Act, 1958 (Central Act 24 of 1958).				expressly provide
			CHAPTER-II				interest in and to
			PROTECTED MONUMENTS			(5)	constituted a gua When the Direc
						(5)	monument unde
Power of	4.	()	Where the Government is of the opinion that it is necessary to				
Government to			protect against destruction, injury, alteration, mutilation, deface				ing to agreement written agreeme
declare monument			ment, removal, dispersion or falling into decay and for preserva			(6)	Nothing in this s
to be protected			tion any -			(0)	monument for c
monument and		(a)	monument;				monument is un
archaeological site		(b)	archaeological site and remains;				
and remains to be			It may, by notification in the official Gazette, give two	Maintenance of	6.	()	The Director ma
protected area.			months' notice of its intention to declare such monument to be a	protected			to the owner of
			protected monument or such archaeological site and remains to	monument by			ment with the G
			be a protected area, as the case may be, and a copy of every such	agreement.			maintenance of t
			notification shall be affixed in a conspicuous place on or near the			(2)	An agreement u
			monument or site and remains, as the case may be.				following matters
		(2)	Any person interested in any such monument or archaeological			(a)	the maintenance
			site and remains may, within two months after the issue of the			(b)	the custody of th
			notification under sub-section(1), object to the declaration of the				may be employe
			monument to be a protected monument or the archaeological			(c)	the restriction of
			site and remains to be a protected area, as the case may be.				(i) to use the mo
		(3)	On the expiry of the said period of two months, the Government				(ii) to charge any
			may, after considering the objections, if any, received by it, declare				ment;
			by notification in the official Gazette, the monument to be a				(iii) to destroy, da
			protected monument or the archaeological site and remains to be				(iv) to build on a
			a protected area, as the case may be.				upto fifty metres
		(4)	A notification published under this section shall, unless and until			(d)	the facilities of a
			withdrawn, be conclusive evidence of the fact that the monument				tion thereof and
			or the archaeological site and remains to which it relates, is a pro				the owner or the
			tected monument or a protected area, as the case may be.			(e)	the notice to be
Acquisition of	5.	(1)	The Director may, with the prior approval of the Government,				which the monu
right of protected			purchase, or take a lease of or accept a gift or bequeath of, any				sale by the owne
monument.			protected monument.				ment, to purchas
		(2)	Where a protected monument is without an owner, the Director			(f)	the payment of a

a notification in the official Gazette assume ip of the monument.

any protected monument, by a written instrument, Director to guardian of the monument, and the vith the approval of the Government accept such

ector has accepted the guardianship of a protected der sub-section (3), the owner shall, except as ded in this Act, have the same estate right, title and to the monument as if the Director had not been uardian thereof.

ector has accepted the guardianship of a protected der sub-section (3), the provisions of this Act relat ents entered into under section 6 shall apply to the nent referred to in the said sub-section.

section shall affect the use of any protected customary religious observances in case the inder religious use.

nay, with the approval of the Government, propose of a protected monument to enter into an agree Government within a specified period for the f the monument.

under this section may provide for all or any of the ers, namely:-

ce of the monument;

the monument and the duties of any person who ved to watch it;

of the owner's right -

nonument for any purpose;

ny fee for entry into, or inspection of the monu

damage, remove, alter or deface the monument; or or near the site of the monument within a radius es;

f access to be permitted to the public or any sec and to the Director and to the person deputed by the Director to inspect or maintain the monument; be given to the Government in case the land on nument is located or any adjoining land is offered for mer, and the right to be reserved to the Govern mase such land, at its market value;

any expenses incurred by the owner or by the

Government in connection with the maintenance of the monu	Application for
ment;	endowment to
the proprietary or other rights which are to vest in the Govern	repair a protected
ment in respect of the monument when any expenses are in	monument.
curred by the Government in connection with the maintenance of	
the monument;	
the appointment of any authority to decide any dispute arising out	
of the agreement; and	
any matter related to the maintenance of the monument which is	
a proper subject of agreement between the owner and	
the Government.	
The terms of agreement under this section may be altered, if	
necessary, with the approval of the Government and with the	
consent, in writing, of the owner provided that it serves the pur	
pose of preserving the monument better.	
The Government or the owner may, at any time after the expira	
tion of ten years from the date of execution of an agreement	
under this section, terminate it on giving six months' notice in writ	Failure or refusal
ing to the other party:	to enter into
Provided that where the agreement is terminated by	agreement.
the owner, he shall pay to the Government the expenses, if any	
incurred by it on its maintenance.	
The agreement under this section shall be binding on any person	
claiming to be owner of the monument to which it relates, from	
through or under a party by whom or on whose behalf the agree	
ment was executed.	
If the owner of a protected monument is unable by reason of	
infancy or other disability, to act for himself, the person legally	
competent to act on his behalf may exercise the powers conf	
erred upon an owner by section 6.	
In the case of protected monument which is a village property, the	
Panchayat for the village where such property vests in the Pan	
chayat or where such property does not vest in a Panchayat, any	
village officer exercising powers of management over such prop	Power to make
erty may exercise the powers conferred upon an owner by sec	order prohibiting
tion 6.	contravention of
Nothing in this section shall be deemed to empower any person	agreement.
not being of the same religion as the person on whose behalf he	
is acting to make or execute an agreement relating to a	
living, that it is to say a functional protected monument which or	
any part of which is regularly used every year for religious worship	

HERITAGE MASTER PLAN COMPREHENSIVE

> When owners are under disability or when it is a village property.

(g)

(h)

(i)

(3)

(4)

(5)

(|)

(2)

(3)

any part of which is regularly used every year for religious worship

or observances of that religion at the time of its protection

7.

If any owner or other person, competent to enter into an agree ment under section 6 for the maintenance of a protected monu ment, refuses, or fails to enter into such an agreement when pro posed to him by the Director, and if any endowment has been created for the purpose of keeping such monument in good re pair or for that purpose among others, the Government may institute a suit in the court of the District Judge, Delhi, or if the estimated cost of repairing the monument does not exceed twenty thousand rupees, may make an application to the District Judge, Delhi for the proper application of such endowment or

8.

(|)

(2)

(|)

(2)

(3)

(|)

10.

9.

part thereof.

Government.

On the hearing of an application made under sub-section (1), the District Judge, Delhi may summon and examine the owner and any person whose evidence appears to him to be necessary, and may pass an order for the proper application of the endow ment or any part thereof, and any such order shall be executed as if it were a decree of a civil court.

If any owner or other person competent to enter into an agree ment under section 6 for the maintenance of a protected monu ment refuses or fails to enter into such an agreement, the Gov ernment may make an order providing for all or any of the mat ters specified in subsection (2) of section 6, and such order shall be binding on the owner or such other person and on every person claiming title to the monument from, through or under, the owner or such other person.

Where an order made under sub-section (1) provides that the monument shall be maintained by the owner or other person competent to enter into an agreement, all reasonable expenses for the maintenance of the monument shall be payable by the

No order under sub-section (1) shall be made unless owner or other person has been given an opportunity of making a repre sentation, in writing, against the proposed order.

If the Director apprehends that the owner or the occupier of a protected monument intends to destroy, remove, alter, mutilate, deface, imperil or misuse the monument or to build on or near the site thereof in contravention of the terms of an agreement under section 6, the Director may, after giving the owner or the occupier an opportunity of making a representation against the proposed action in writing, make an order prohibiting any such contravention of the agreement:

Provided that no such opportunity may be given in a case

Power to make			where the Director, for reasons to be recorded in writing, is sat
order prohibiting contravention of agreement.		(2)	fied that it is not expedient or practicable to do so. Any person aggrieved by an order under this section may appe to the Government within such time and in such manner as ma be prescribed in this behalf and the decision of the Governmer in this regard shall be final.
Enforcement of an agreement.	11.	(1)	If an owner or other person who is bound by an agreement for the maintenance of a monument under section 6 refuses o fails, within such reasonable time as the Director may decide, to do any act which in the opinion of the Director may authorized person to do any such act, and the owner or other person sha be liable to pay the expenses as the owner or the other person may be liable to pay under the agreement.
		(2)	If any dispute arises regarding the amount of expenses payable the owner or other person under sub-section (1), it shall be re ferred to the Government whose decision shall be final.
Purchasers at certain sales and persons claiming	12.		Every person who purchases at a sale, for arrears of land rever or any other public demand, any land on which is situated a monument, in respect of which an instrument has been exect
through owner bound by instrument			ed by the owner for the time being under section 5 or section 6, and every person claiming any right, title or interest to or in monument from, through or under an owner who executed ar
executed by owner. Compulsory	3.		such instrument, shall be bound by such instrument. If the Government apprehends that a protected monument is danger of being destroyed, injured, misused, or allowed to fall ir
acquisition of a protected monument.			decay, it may acquire the protected monument under the provision of the Land Acquisition Act, 1894 (1 of 1894), as if the maintenance of protected monument were a public purpose
Maintenance of certain protected	14.	()	within the meaning of that Act. The Government shall maintain every monument which has b acquired under section 13 or in respect of which any of the rig
monuments.		(2)	mentioned in section 5 have been acquired. When the Director has accepted the guardianship of a protect monument, under section 5, he shall, for the purpose of mainta

ing such monument have access to the monument at all reason

ablle times, by himself and by his agents, subordinates and work

men, for the purpose of inspecting the monument, and for the

consider necessary or desirable for the maintenance thereof.

The Director may receive voluntary contributions towards the

cost of maintaining a protected monument and may give such

general or special orders or directions as he considers necessary

purpose of bringing such material and doing such acts as he may

Voluntary contributions.

15.

			recei Provi be ap was o
Protection of places of worship from misuse,	16.	(1)	A pro this A not b
pollution or desecration.		(2)	Whe unde gift o monu part ship o due p part
		(a)	by pr cond in ch with any p muni
		(b)	by ta half.
Prohibited area	17.		An a
and regulated area.			shall ing a

Preservation amenities of

protected

monuments.

18. (1)

(a)

- area'') -

for the management and applications of the contributions so ived by him:

ided that no contribution received under this section shall pplied to any purpose other than the purpose for which it contributed without the consent, in writing, of the donor.

rotected monument maintained by the Government under Act which is a place of worship under active religious use, shall be used for any purpose inconsistent with its character. ere the Government has acquired a protected monument er section 13, or has purchased, or taken a lease or accepted a or bequest or assumed guardianship of, a protected ument under section 5, and such monument or any thereof is actually used every year for religious wor or observances by any community, the Director shall make provision for the protection of such monument, or thereof, from pollution or desecration -

rohibiting the entry therein except in accordance with the ditions prescribed with the concurrence of the persons, if any, harge of the said monument or part thereof, and connected any religious practice or observances in relation thereto, of person not entitled to enter by religious usages of the com ity by which the monument or part thereof is used, or aking such other action as he may think necessary in this be

area up to fifty meters from the protected limits of monument be declared as prohibited area for any construction and min ctivities near or adjoining protected monuments and further beyond it up to one hundred meters as regulated area in which construction and mining activities can be undertaken only after getting permission of the Government and further subject to any rules made under this Act.

If the Government is of opinion that for the purpose of preserving the reasonable amenities of any protected monument, it is neces sary so to do, the Government may, subject to the provisions of this section, by notification in the official Gazette, in respect of any area comprising or adjacent to the site of such monument, speci fied in such notification (hereinafter referred to as "the controlled

prohibit or restrict the construction, erection or execution of building, structure and other work within the controlled area, or the alteration or extension of any such building, structure, or work

		in such manner as to materially affect their external ap		(3)	
		pearance;			
	(b)	prescribe the position, height, site, materials, colour and			
		screening and otherwise regulate the external appearance			
		of buildings, structures and other work within the			
		controlled area;			
	(C)	require any local authority -			(a)
		(i) to construct any approach road to any protected			
		monument; or			
		(ii) to demolish any public convenience vesting in it, that is			(b)
		to say, a latrine, urinal, dustbin, rubbish dump and the like,			
		located close to or in the vicinity of any protected monu		(4)	
		ment;			
	(d)	otherwise restrict the use of the land within the con			
		trolled area;		(5)	
	(e)	otherwise restrict the use of the land within the con			
		trolled area to such extent as is necessary for the pur			
		pose of preserving the reasonable amenities of the pro			
		tected monument; and			
	(f)	provide for such matters as appear to the Government to			
		be incidental to or consequential on the foregoing provi			
		sions of this section, or to be necessary for giving effect to			
		those provisions.			
(2)		Not less than forty five days before issuing a notification			(a)
		under subsection (1), the Government shall cause to be			
		published in the official Gazette, in the controlled area,			
		and in the village and at the headquarters of the Tehsil			(b)
		in which the controlled area is situated, a notification to			
		the effect that those who wish to make any objection to			
		the issue of such a notification under sub-section (1), may		(6)	
		submit their objections in writing to the Government			
		or appear before any officer duly authorized in that be			
		half, to hear objections on behalf o the Government,			
		within one month of the publication of the notification in			
		the official Gazette or within fifteen days from the date of	Power to prevent 19.		
		the publication of the notification in the controlled area,	destruction of		
		whichever period expires later.	monument.		
(3)		If on the expiration of the time-limits allowed by sub-sec			
		tion (2) for the filing of objections, no objection has been			
		made, the Government shall proceed at once to issue the			
		notification under sub-section (1) but if any objection has			
		been made, the Government may, after such objection			

has been considered or heard, as the case may be, either-

94 CITY LEVEL PROJECT

If on the expiration of the time-limits allowed by sub-sec tion (2) for the filing of objections, no objection has been made, the Government shall proceed at once to issue the notification under sub-section (1) but if any objection has been made, the Government may, after such objection has been considered or heard, as the case may be, eitherabandon the proposal to issue the notification under subsection (1);

issue the notification under sub-section (1) with such modification, if any, as it thinks fit.

or

or

ment.

The decision of the Government on the question of issu ing the notification under sub-section (1) shall be final and conclusive.

Nothing contained in any notification under sub-section (1) shall affect any building, structure or other work or any alteration or extension thereof, if it was constructed, erected or executed before the date when notice of intention to issue such a notification was given under sub-section (2), and for the purpose of this provision, a building, structure, or other work and any alteration on extension thereof shall be deemed to have been con structed, erected or executed before that date if its construction, erection or execution was begun bef ore that date;

if, and so far as, its construction, erection, or execution was necessary for the purpose of performing a contract made before that date.

Any person whose property is injuriously affected by the coming into force of a notification under sub-section (1) shall, subject to the provisions of section 31, be entitled to obtain compensation in respect thereof from the Govern

Notwithstanding anything contained in this Act, where the Director is of the opinion that a particular monu ment which has not been declared a protected monument under this Act is being destroyed either delib erately or otherwise and the same needs to be preserved in the public interest, he shall take such steps as may be necessary to prevent destruction of the monument.

lssue of notice to	20.	(1)	If the Government is of the opinion that any persons are in		22.	(1)	\M/hom rights have h
show cause for an	20.	(1)	unauthorized occupation of any monument whose ownership		ZZ.	(1)	Where rights have be
order of eviction.			rests with the Government and that they should be evicted, the				of any monument in
order of eviction.			Director shall issue in the manner hereinafter provided a notice in				any sale, lease, gift or
							relinquish rights so a
			writing calling upon all persons concerned to show cause why an				time being be the ov
			order of eviction should not be made.			$\langle \mathbf{O} \rangle$	not been acquired.
		(2)	The notice shall-			(2)	The Director may, w
		(a)	specify the grounds on which the order of eviction is proposed to				relinquish the guardia
			be made; and				under this Act.
		(b)	require all persons concerned, that is to say, all persons who are,	Rights of access to	23.		Subject to any rules
			or may be, in occupation of, or claim any interest in, the monu	a protected			right of access to any
			ment -	monument.			
			(i) to show cause, if any, against the proposed order on or				CHAPTER-
			before such date as is specified in the notice, being a date				PROTECTED A
			not earlier than seven days from the date of issue thereof;	Destrictions on	24	(1)	Nie nemen induding
			and	Restrictions on	24.	(1)	No person including
			(ii) to appear before the Director on the date specified in	enjoyment of			shall construct any b
			the notice along with the evidence which they intend to	property rights			on any mining, quarry
			produce in support of the cause shown, and also personal	in protected			like nature in such ar
			hearing, if such hearing is desired.	areas.			any other manner w
		(3)	The Director shall cause the notice to be served by having it af				Provided that
			fixed on the outer or some other conspicuous part of the monu				to prohibit the use o
			ment and in such other manner as may be prescribed where				of cultivation if such
			upon the notice shall be deemed to have been duly given to all				more than one foot
			persons concerned.			(2)	The Government ma
		(4)	Where the Director knows or has reason to believe that any				ed by any person wi
		. ,	persons are in occupation of the monument, then, without preju				provisions of sub-sec
			dice to the provisions of sub-section (3), he shall cause a copy of				period and, if the per
			the notice to be served on every such person by registered post				the Director may cau
			or by delivering or tendering it to that person or in such other				son shall be liable to
			manner as may be prescribed.	Power to acquire	25.		If the Government is
				a protected area.	23.		an antiquarian remai
Eviction of	21.	()	If, after considering the cause, if any, shown by any person in	a protected area.			or archaeological val
unauthorized			pursuance of a notice under section 20 and any evidence pro				sions of the Land Ac
occupants.			duced by him in support of the same and after a personal hear				
			ing, if any ,given under clause (b) of sub-section (2) of section				sition were for a pub
			20, the Director if satisfied that the monuments are in unauthor				CHAPTER-
			ized occupation, the Director may make an order of eviction, for			A	RCHAEOLOGICAL E
			reasons to be recorded therein, directing that the monuments	Excavations in	26.		Subject to the provis
			shall be vacated on such date as may be specified in the order, by	protected areas.			and Archaeological S
			all persons who may be in occupation thereof, and cause a copy	r			Director or an office
			of the order to be affixed on the outer door or some other con				son holding a licence
			spicuous part of the monuments.				as "the licencee") ma

96 CITY LEVEL PROJECT

ave been acquired by the Government in respect ent in the official gazette under this Act by virtue of gift or will, the Government may by notification, so acquired, to the person who would, for the he owner of the monument, as if such rights had red.

ay, with the prior sanction of the Government uardianship of a monument which he has assumed

rules made under this Act, the public shall have a so any protected monument or part thereof.

TER-III ED AREAS

uding the owner or occupier of a protected area any building within the protected area or carry quarrying, excavating, blasting or any operation of a ach area, or utilize such area or any part thereof in her without the permission of the Government: ed that nothing in this sub-section shall be deemed use of any such area or part thereof for purpose such cultivation does not involve the digging of not foot of soil from the surface.

nt may, by order, direct that any building construct on within a protected area in contravention of the b-section (1) shall be removed within a specified he person refuses or fails to comply with the order, ay cause the building to be removed and the per ble to pay the cost of removal.

ent is of opinion that any protected area contains remains, monument or site which is of historical al value, it may acquire such area under the provi and Acquisition Act, 1894 (1 of 1894), as if the acqui a public purpose within the meaning of that Act.

TER-IV AL EXCAVATIONS

provisions of section 24 of the Ancient Monuments gical Sites and Remains Act, 1958 (24 of 1958), the officer authorized by him in this behalf or any per sence granted in this behalf (hereinafter referred to '') may, after giving notice, in writing to the Deputy

Excavations in an area other than a protected area.	27.	(1)	Commissioner of the area concerned and the owner enter upon and make excavations in any protected area. Commissioner of the area concerned and the owner enter upon and make excavations in any protected area. Subject to the provisions of section 24 of the Ancient Monuments and Archaeological Sites and Remains Act, 1958 (24 of 1958), where the Director has reasons to believe that any area, not being a protected area, contains ruins or relics so historical or archaeological importance, he or an officer authorized by him in this behalf may, after giving notice in writing to the Deputy Com missioner of the area concerned and the owner enter upon and make excavations in this area. At the conclusion of the excavation operations, the Director or an officer authorized by him shall give in writing to the owner of the	Assessment of market value or compensation.	30.		diminution of pro- The market value empowered to p compensation to thing done under of such market w ner provided for of the Land Acq be made applica Provided Land Acquisition cerned shall be a person nominated
			land from where such antiquities have been discovered as to the nature and number of such antiquities.				the occupier fail be fixed by the
Compulsory acquisition of	28.	()	The antiquity or any other archaeological material discovered at a site, whether located in a protected area or not, will be acquired	Special provision	31.	()	this behalf. No person shall
antiquities etc.			by the Government.	as to			order issued sub months from th
discovered		(2)	Where, as a result of any chance discovery or as a result of any	compensation			
during			unauthorized digging in any area, any antiquities or remains are	under section 18.			force, or within
excavation			discovered, the Director, shall as soon as practicable, examine such				cial circumstance
operations and			antiquities and submit a report to the Government in such man			(2)	ner.
casual digging.			ner and containing such particulars as may be prescribed.			(2)	A person shall r
		(3)	Until an order for the compulsory purchase of any such antiquities				fact that any act
			is made under sub-section (4), the Director shall keep them in				been rendered a
			such safe custody as he may deem fit after proper documentation.				or thing was do
		(4)	On receipt of a report under sub-section (2), the Government				issued, or by rea
			may make an order for the compulsory purchase of any such				tract made by h
			antiquities.				notification.
		(5)	When an order for the compulsory purchase of any antiquity or			(3)	Where any prov
			art object is made under sub-section (4), the ownership of such				the notification
			antiquity or art object shall vest in the Government with effect				other Act, no co
			from the date of the order.				property being
							cation if comper
							or was not paya
			PRINCIPLES OF COMPENSATION				ously affected by
Compensation	29.		Any owner or occupier of land who has sustained any loss or			(4)	Where any prov
for loss or			damage or any diminution of profits from the land by reason				fore it came into
damage.			or any entry on, or excavation in, such land or the exercise of any				order, regulation
			other power conferred by or under this Act shall be paid			(a)	if no compensa
			compensation by the Government for such loss, damage or				inclusion of that

profits.

alue of any property which the Government is o purchase at such value under this Act or the to be paid by the Government in respect of any der this Act, shall, where any dispute arise in respect at value or compensation, be ascertained in the man for in section 3,5,8 to 34, 45 to 47, 51 to 52 cquisition Act, 1894 (1 of 1894), so far as they can icable;

ded that when making an inquiry under the said on Act, the Deputy Commissioner of the area con e assisted by two assessors, one of whom shall be ated by the Government and the other, a person the owner or the occupier, or, in case the owner or ail to nominate an assessor within such time as may e Deputy Commissioner of the area concerned in

all be entitled to compensation in respect of any ub-section (1) of section 18 unless, within three the date on which such notification comes into n such further time as the Government may in spe nces allow, he makes a claim in the prescribed man

I not be entitled to compensation by reason of the ct or thing done or caused to be done by him has d abortive by such notification if, or so far as, the act lone after the date on which the notification was eason of the fact that the performance of any con him after that date is prohibited as a result of the

rovision of such notification was, immediately before n came into force, already in force by virtue of any compensation shall be payable by reason of any g injuriously affected by that provision of the notifi pensation has been paid or could have been claimed, yable, by reason of that property having been injuri by the provision already in force.

ovision of such notification could, immediately be not force have been validly included in a scheme, on or bye-law, by virtue of any other Act sation would have been payable by reason of the at provision in that scheme, order; regulation or

ER PLAN				byelaw, no compensation shall be payable in respect of that notifi cation;
AGE MASTI			(b)	and if compensation would have been so payable, the compensation payable in respect of that provision of the notification shall not be greater than the compensation which would have been so pay able.
E HERIT			(5)	The amount of the sum which is to be paid as compensation in respect of such a notification, in case of any dispute, shall be determined in accordance with the provisions of section 31.
COMPREHENSIVE HERITAGE MASTER PLAN	Delhi Archaeological Council.	32.	(1)	There shall be constituted an Advisory Council for ancient and historical monuments and archaeological sites and remains of State importance to be called in Delhi Archaeological Advisory Council (hereinafter referred to as the Advisory Council) for the purpose of advising the Government on matters of policy relating to the field of archaeology in the National Capital Territory of Delhi.
			(2)	The Advisory Council shall be constituted by the Government and shall consist of a Chairman who will be Minister of Education, Government of National Capital Territory of Delhi and Director of the Department of Archaeology of the Government of National Capital Territory of Delhi will be Member Secretary and 16 members to be nominated by the Government for a period of two years and further subject to any rules made under this Act.
	Delegation of power.	33.		The Government may, by notification in the official gazette, direct that any powers conferred on it by or under this Act shall, subject to such conditions as may be specified in the direction, be also exercisable by such officer or authority subordinate to the Government as may be specified in the direction.
	Penalties.	34.	(1)	 Whoever - (i) destroys, removes, injures, alters, adds, deface, imperils or mis use a protected monument, or site and remains; or (ii) being the owner, or the occupier of a protected monument, contravenes an order made under sub-section (1) of section 9 or under sub-section (1) of section 10; or (iii) removes from a protected monument, any sculpture, carving,

image, bas-relief, inscription, pillar, brackets, stones, artifacts or

(iv) does any act in contravention of sub-section (1) of section 24;

shall be punishable with imprisonment which may extend to two

years or with fine which may extend to fifty thousand rupees, or

other like material or objects; or

with both.

Compounding of 35. (1) offences. (2) Jurisdiction to 36. try offences. Certain offences 37. to be cognizable. 38.

regarding fine.

Penalties.

34.

(|)

(2)

Whoever with both. land revenue.

100 CITY LEVEL PROJECT

- (i) destroys, removes, injures, alters, adds, deface, imperils or mis use a protected monument, or site and remains; or
- (ii) being the owner, or the occupier of a protected monument,contravenes an order made under sub-section (1) of section 9or under sub-section (1) of section 10; or
- (iii) removes from a protected monument, any sculpture, carving, image, bas-relief, inscription, pillar, brackets, stones, artifacts or other like material or objects; or
- (iv) does any act in contravention of sub-section (1) of section 24; shall be punishable with imprisonment which may extend to two years or with fine which may extend to fifty thousand rupees, or

Any person who contravenes any of the provisions of a notifica tion issued under sub-section (1) of section 18 shall be punish able with fine which may extend to fifty thousand rupees, and if the contravention is continued after conviction, with a further fine which may extend to two hundred and fifty rupees for each day of continued contravention, any if such contravention is con tinued after the expiry of such period as the Court may determine, the Government shall, in addition, have power to do all such acts as its opinion are necessary for removing so much of the building, structure or work as is not in conformity with such provisions, and any expense incurred by the Government shall be recoverable from the person convicted, as an arrear of

The Director or any person authorized by him by general or spe cial orders in this behalf, may either before or after institution of the proceedings compound any offences made punishable under this Act for such amount as the Government may by notification in the official Gazette, specify in this behalf.

Where an offence has been compounded under sub-section (1), the offender, if in custody, shall be discharged and no further pro ceedings shall be taken against him in respect of such offence.

- No Court inferior to that of a Metropolitan Magistrate shall try any offence punishable under this Act.
- Notwithstanding anything contained in section 29 of the Code of Criminal Procedure, 1973 (II of 1974), any offence under clause (i) or clause (iii) of sub-section (1) of section 34, shall be deemed to be acognizable offence within the meaning of that Code.
- Notwithstanding anything contained in section 31 of the Code of Criminal Procedure, 1973 (II of 1974), it shall be lawful for any

			Metropolitan Magistrate to pass a sentence of fine exceeding two			(e)	the manner in w
			thousand rupees on any person convicted of an offence, which				time within whic
			under this Act is punishable with fine exceeding two thousand			(f)	the form and ma
			rupees.			()	the time within v
Recovery of	39.		Any amount due to the Government from any person under this			(g)	the manner of se
amount due to			Act may, on a certificate issued by the Director, be recovered in			(h)	the manner in w
Government.			the same manner as an arrear of land revenue.				archaeological p
Power to declare	40.		If the Government is of the opinion it is no longer necessary to			(i)	the form of any
protected			protect any protected monument or protected area, it may, by				section 20 of thi
monument, and			notification in the official Gazette make a declaration to that effect			(j)	the procedure to
protected area to			and thereupon such monument or area shall cease to be			07	under sub-sectio
be no longer such			a protected monument or protected area, as the case may be.			(k)	the term of the
monument or						()	the member of t
area.						(I)	any other matte
Power to correct	41.		Any clerical or typographical mistake, patent error or error arising			(3)	Any rule made u
mistakes, etc.			from an accidental slip or omission in the description of any			(-)	shall be punishat
			monument or archaeological site and remains declared to be				(i) in the ca
			protected monuments or protected areas, as the case may be,				subsecti
			under this Act may, at any time, be corrected by the Director by				three m
			notification in the official gazette.				thousan
Protection of	42.		No suit for compensation and criminal proceeding shall lie against				(ii) in the ca
action taken	12.		any public servant for any action which is in good faith done or				subsecti
under Act.			intended to be done in good faith under this Act.				five tho
Power to make	43.	()	The Government may, by notification in the official gazette and			(4)	Every rule made
rules.	IJ.	(1)	subject to the condition of previous publication, make rules for			(')	after it is made, l
Tules.			carrying out the purposes of this Act.				the National Ca
		(2)	In particular, and without prejudice to the generality of the forego				a total period of
		(2)	ing power, such rules may provide for all or any of the following				sion or in two o
			matters, namely -				expiry of the ses
		(\mathbf{a})	the prohibition or regulation by licensing or otherwise of mining,				successive sessio
		(a)	quarrying, excavating, digging, blasting or any operation of a like				modification in t
			nature which, in the opinion of the Government, has jeopardized				not be made, the
							modified form c
			or is likely to jeopardize the safety of the monument, or the area,				that any such me
			as the case may be, near a protected monument or area				dice to the valid
			or the construction of buildings on land adjoining such monument				dice to the valid
			or area and the removal or unauthorized occupation, or construc	Repeal.	44.		The Ancient Mo
		(1-)	tion activity;				its application to
		(b)	the right of access of the public to a protected monument and				to have effect in
			fee, if any, to be charged therefore;				archaeological si
		(c)	the form and contents of the report of the Director under sub-				thereto, to which
			section (2) of section 28;				or omitted to be
		(d)	the form in which applications for permission under section 24				

may be made and the particulars which they should contain;

- which a claim shall be made under this Act and the hich it may be preferred;
- manner of preferring an appeal under this Act and in which it may be preferred;
- f service of any order or notice under this Act; which excavations and other like operations for purposes may be carried on;
- ny notice required or authorized to be given under this Act and the manner in which it may be served; to be followed in taking possession of a monument, tion (2) of section 21 of this Act.
- ne office, traveling and other allowances payable to of the Advisory Council; and
- ter which is or may be prescribed.
- e under this section may provide that breach thereof nable -
- case of a rule made with reference to clause (a) of ction (2), with imprisonment which may extend to months, or with fine which may extend to twenty and rupees, or with both;
- case of a rule made with reference to clause (b) of ction (2), with fine which may extend to nousand rupees.
- ade under this Act shall be laid, as soon as may be e, before the House of the Legislative Assembly of Capital Territory of Delhi, while it is in session, for of thirty days which may be comprised in one ses o or more successive sessions, and if, before the sessions immediately following the session or the sions aforesaid, the House agrees in making any n the rule, or the House agrees that the rule should the rule shall thereafter have effect only in such n or be of no effect, as the case may be; so, however, modification or annulment shall be without preju lidity of anything previously done under that rule.
- 10numents Preservation Act, 1904 (VII of 1904), in to the National Capital Territory of Delhi shall cease in relation to ancient and historical monuments, sites and remains and all other matters pertaining nich this Act applies, except in respect of things done be done before the commencement of this Act.

Power to remove	45. If any difficulty arises in giving effect to the provisions of this Act, the Govern-	9.6 Extracts from "Unified Building Bye Laws
difficulties.	ment may, by order not inconsistent with the provisions of	
	the Act, remove the difficulty:	I. Conservation of Heritage Sites including Heritage Building,
	Provided that no such order shall be made after the expiry of a	Areas (Please refer clause 2.18.2 and 7.26 of this document)
	period of two years from the commencement of this Act.	

V. K. BANSAI Jt. Secretary Conservation of Heritage sites shall include buildings, artifacts, structures, areas and precincts of historic, aesthetic, architectural, cultural or environmentally significant (heritage buildings and heritage precincts), natural feature areas of environmental significance or sites of scenic beauty.

I.I. Applicability: This regulation shall apply to heritage sites which shall include those buildings, artifacts, structures, streets, areas and precincts of historic, architectural, aesthetic, cultural or environmental value (hereinafter referred to as Listed Heritage Buildings/Listed Heritage Precincts) and those natural feature areas of environmental significance or of scenic beauty including but not restricted to, sacred groves, hills, hillocks, water bodies (and the areas adjoining the same), listed in notification(s) to be issued by Government/identified in Master Plan.

I.I.I Definitions:

- (a)
- (c) than one of these.
- (d) retarding deterioration.
- (e) new materials.
- (f) shall not include either recreation or conjectural reconstruction.
- Responsibility of the Owners of Heritage Buildings: It shall be the duty of the owners of heritage build 1.2 nance of the buildings. The Government, the Municipal Corporation of Delhi or the Lo

ws for Delhi 2016", Annexure-II

g, Heritage/ Precincts anNatural Feature

"Heritage Buildings" means and includes any building of one or more part thereof and/ or structure and/or artifact which requires conservation and/or preservation for historical and/or environmental and/or architectural and/or artisanary and/or aesthetic and/or cultural and /or environmental and/or ecological purpose and includes such portion of land adjoining such building or part thereof as may be required for fencing or covering or in any manner preserving the historical and/or architectural and/or aesthetic and/or cul tural value of such building.(b) means and includes any space that requires conservation and/or preservation for historical and/or architectural and/or aesthetic and/or cultural and/ or environmental and/or ecological purpose. Such space may be enclosed by walls or other boundaries of a particular area or place or building or by an imaginary line drawn around it. "Heritage precincts" means all the processes of looking after a place so as to retain its his torical and/or architectural and/or aesthetic and/or cultural significance and includes mainte nance, preservation, restoration, reconstruction and adoption or a combination of more

"Conservation" means and includes maintaining the fabric of a place in its existing state and

"Preservation" means and includes returning the existing fabric of a place to a known earlier state by removing accretions or by reassembling existing components without introducing

"Reconstruction" means and includes returning a place as nearly as possible to a known ear lier state and distinguished by the introduction of materials (new or old) into the fabric. This

ings and buildings in heritage precincts or in heritage streets to carry out regular repairs and mainte

- 1.3 Restrictions on Development / Re-development / Repairs etc.:
 - (i) No development or redevelopment or engineering operation or additions/ alterations, repairs, renovations including painting of the building, replacement of special features or plastering or demolition of any part thereof of the said listed buildings or listed precincts or listed natural feature areas shall be allowed except with the prior permission of Com missioner; MCD, Vice Chairman DDA/Chairman NDMC. Before granting such permission, the agency concerned shall consult the Heritage Conservation Committee to be appointed by the Government and shall act in accordance with the advice of the Heritage Conserva tion Committee.
 - Provided that, before granting any permission for demolition or major alterations /additions (ii) to listed buildings (or buildings within listed streets or precincts, or construction at any listed natural features, or alternation of boundaries of any listed natural feature areas, objections and suggestions from the public shall be invited and shall be considered by the Heritage Conservation Committee.
 - Provided that, only in exceptional cases, for reasons to be recorded in writing, the Commis (iii) sioner, MCD/Vice Chairman DDA /Chairman NDMC may refer the matter back to the Heritage Conservation Committee for reconsideration. However, the decision of the Heritage Conservation Committee after such reconsideration shall be final and binding.
- 1.4 Penalties: Violation of the regulations shall be punishable under the provisions regarding unauthorized development. In case of proved deliberate neglect of and/ or damage to Heritage Buildings and Heritage precincts, or if the building is allowed to be damaged or destroyed due to neglect or any other reason, in addition to penal action provided under the concerned Act, no permission to construct any new building shall be granted on the site if a Heritage Building or Building in a Heritage Precinct is damaged or pulled down without appropriate permission from Commissioner, MCD/Vice Chairman DDA/Chairman NDMC.

It shall be open to the Heritage Conservation Committee to consider a request for re building/reconstruction of a Heritage Building that was unauthorized demolished or damaged, provided that the total built-up area in all floors put together in such new construction is not in excess of the total built up area in all floors put together in the original Heritage Building in the same form and style in addition to other controls that may be specified.

Preparation of List of Heritage Sites including Heritage Buildings, Heritage Precincts and Listed 1.5 Natural Features Areas: Preparation of List of Heritage Sites including Heritage Buildings, Heritage Precincts and Listed Natural Features Areas is to be prepared and supplemented by the Commissioner MCD/Vice-Chairman DDA/Chairman NDMC on the advice of the Heritage Con servation Committee. Before being finalized, objections and suggestions of the public are to be invited and considered. The said list to which the regulation applies shall not form part of this regu lation for the purpose of Building Bye-laws. The list may be supplemented from time to time by Government on receipt of proposal from the agency concerned or by Government suo moto provided that before the list is supplemented, objections and suggestions from the public be invited and duly considered by the Commissioner, MCD/Vice-Chairman DDA/Chairman NDMC and/or Government and/or Heritage Conservation Committee.

When a building or group of building or natural feature areas are listed it would automati

cally mean (unless otherwise indicated) that the entire property including its entire compound/plot boundary along with all the subsidiary structures and artifacts, etc. within the compound/ plot boundary, etc. shall form part of list.

- Alteration/Modification/Relaxation in Development Norms: On the advice of the said 1.6 Heritage Conservation Committee to be appointed by the Government and for reasons to be recorded in writing, the Commissioner, MCD/Vice-Chairman DDA/Chairman NDMC shall follow the procedure as per DDA Act, 1957 to alter, modify or relax the Development Control Norms prescribed in the Master Plan Delhi, or Building Bye-laws of Delhi if required, for the conservation or preservation or retention of historic or aesthetic or cultural or architectural or environmental quality of any heritage site.
- 1.7 Heritage Precincts/ Natural Feature Areas: In case of streets, precincts, areas and, (where deemed areas which shall be framed by the Commissioner, MCD/Vice-Chairman DDA/Chairman NDMC on the advice of the Heritage Conservation Committee.

Before finalizing the special separate regulations for precincts, streets, natural features, areas, the draft of the same shall be published in the official gazette and in leading I newspapers for the purpose of inviting objections and suggestions from the public. All objection and suggestions re ceived within a period of 30 days from the date of publication in the official gazette shall be consid ered by the Commissioner, MCD/Vice-Chairman DDA/Chairman NDMC/Heritage Conservation Committee.

After consideration of the above suggestions and objections, the agency concerned act ing on the advice of the Heritage Conservation Committee shall modify (if necessary) the afore said draft separate regulations for streets, precincts, areas and natural features and forward the same to Government for notification.

- 1.8 Road Widening: Widening of the existing roads under the Master Plan Delhi/ Zonal Development Plan or in the Layout Plan shall be carried out considering the existing heritage buildings (even if they are not included in a Heritage Precinct) or which may affect listed natural features areas.
- 1.9 included in the Heritage Conservation List, if the owner /owners agree to maintain the listed heri convert part or whole thereof of the non-commercial area within such a heritage building to com mercial /office use/hotel. Provided that if the heritage building is not maintained suitably or if the heritage value of the building is spoiled in any manner, the commercial /office /hotel use shall be disallowed.

necessary by the Heritage Conservation Committee) natural feature areas notified as per the provi sions of this Building Bye-Laws No. 23.3 above, development permissions shall be granted in accor dance with the special separate regulation prescribed for respective streets, precincts/natural feature

Incentive Uses for Heritage Buildings: In cases of buildings located in non-commercial use Zones tage building as it is in the existing state and to preserve its heritage state with due repairs and the owner /owners/ lessees give a written undertaking to the effect, the owner/owners/lessees may be allowed with the approval of the Heritage Conservation Committee within permissible use zone to

- 1.10 *Maintaining Skyline and Architectural Harmony*: After guidelines are framed, building within heritage precincts or in the vicinity of heritage sites shall maintain the skyline in the precinct and follow the architectural style (without any high-rise or multistoried development) as may be existing in the sur rounding area, so as not to diminish or destroy the value and beauty of or the view from the said heritage sites. The development within the precinct or in the vicinity of heritage sites shall be in ac cordance with the guidelines framed by the Commissioner, MCD/ Vice-Chairman DDA/Chairman NDMC on the advice of the Heritage Conservation Committee or separate regulations/ guidelines: if any, prescribed for respective zones by DDA/NDMC/MCD.
- 1.11 Restrictive Covenants: Restrictions existing as on date of this Notification imposed under covenants, terms and conditions on the leasehold plots either by Government or by Municipal Corporation of Delhi or by Delhi Development Authority or by New Delhi Municipal Council shall continue to be imposed in addition to Development Control Regulations. However, in case of any conflict with the heritage preservation interest/environmental conservation, this Heritage Regulation shall prevail.
- 1.12: Grading of the Listed Buildings/Listed Precincts: Listed Heritage Buildings/Listed Heritage Precincts may be graded into three categories. The definition of these and basic guidelines

Listing does not prevent change of ownership or usage. However, change of use of such Listed Heritage Building/Listed Precincts is not permitted without the prior approval of the Heritage Conservation Committee. Use should be in harmony with the said listed heritage site.

Grade I	Grade-II	Grade-III
(A) Definition	Heritage Grade-II (A&B) com-	Heritage Grade-III comprises
Heritage Grade-I comprises build-	prises of buildings and precincts	building and precincts of im-
ings and precincts of national or	of regional or local importance	portance for townscape; that
historic importance, embodying	possessing special architectural	evoke architectural, aesthetic or
excellence in architectural style,	or aesthetic merit, or cultural or	sociological interest though not
design, technology and material	historical significance though of a	as much as in Heritage Grade-II.
usage and/ or aesthetics; they may	lower scale in Heritage Grade-I.	These contribute to determine
be associated with a great historic	They are local landmarks, which	the character of the locality and
event, personality, movement or	contribute to the image and	can be representative of lifestyle
institution. They have been and are	identify of the region. They may	of a particular community or
the prime landmarks of the region.	be the work of master craftsmen	region and may also be distin-
All natural sites shall fall within	or may be models of proportion	guished by setting, or special
Grade-I.	and ornamentation or designed	character of the façade and uni-
	to suit a particular climate.	formity of height, width and scale.
(B) Objective:		
Heritage Grade-I richly deserves	Heritage Grade-II deserves intel-	Heritage Grade-III deserves
careful preservation.	ligent conservation.	intelligent conservation (though
		on a lesser scale than Grade-II
		and special protection to unique
		features and attributes).

Grade I	Grade-II	Grade-III
(C) Scope for Changes:		
No interventions be	(Grade-II (A) Internal changes	Internal changes and adaptive re-
permitted either on exterior	and adaptive re-use may by and	use may by and large be allowed.
or interior of the heritage	large be allowed but subject to	Changes an include extensions
building or natural features	strict scrutiny. Care would be	and additional buildings in the
unless it is necessary in the	taken to ensure the conservation	same plot or compound. How-
interest of strengthening and	of all special aspects for which it	ever, any changes should be such
prolonging, the life of the	is included in Heritage Grade-II	that they are in harmony with
buildings/or precincts or any	Grade-II (B) In addition to the	and should be such that they
part or features thereof. For	above, extension or additional	do not detract from the existing
this purpose, absolutely	building in the same plot or com-	heritage building/precinct.
essential and minimum	pound could in certain circum-	
changes would be allowed	stances, be allowed	
and they must be in	provided that the extension/	
conformity with the original.	additional building is in harmony	
	with (and does not detract from)	
	the existing heritage building(s)	
	or precincts especially in terms of	
	height and façade.	
(D) Procedure:		
Development permission for the	Development permission for the	Development permission for the
changes would be given on the ad-	changes would be given on the	changes would be given on the
vice of the Heritage Conservation	advice of the Heritage Conserva-	advice of the Heritage Conserva-
Committee	tion Committee.	tion Committee.
(E) Vistas/ Surrounding Develop-		
ment:		
All development in areas	All development in areas	All development in areas sur-
surrounding Heritage Grade-	surrounding Heritage Grade-II	rounding Heritage Grade-III shall
I shall be regulated and controlled,	shall be regulated and controlled,	be regulated and controlled,
ensuring I that it does not mar the	ensuring I that it does not mar	ensuring I that it does not mar
grandeur of, or view from Heritage	the grandeur of, or view from	the grandeur of, or view from
Grade-I	Heritage Grade-II	Heritage Grade-III

Nothing mentioned above should be deemed to confer a right on the owner /occupier of the plot to demolish or reconstruct or make alterations top his heritage building/buildings in a heritage precinct or on a natural heritage site if in the opinion of the Heritage Conservation Committee, such demolition/reconstruction/alteration is undesirable.

The Heritage Conservation Committee shall have the power to direct, especially in areas designated by them, that the exterior design and height of buildings should have their approval to preserve the beauty of the area.

1.13 Signs and Outdoor Display Structures Including Street Furniture on Heritage Sites: Commissioner, MCD/ Vice-Chairman DDA/Chairman NDMC on the advice of the Heritage Conservation Committee shall frame regulations or guidelines to regulate signs, outdoor display structures and street furniture on heritage sites.

1.14 Composition of Heritage Conservation Committee:- The Heritage Conservation Committee shall be appointed by the Government comprising of:

i.	Special Secretary/Additional Secretary,	Chairman
	(Ministry of Urban Development)	
ii.	Additional Director General (Architecture), CPWD	Member
iii.	Structural Engineer having experience of ten years	Member
	In the field and membership of the Institution of	
	Engineers, India Architect having 10 years experience	
	a. Urban Designer	
	b. Conservation Architect	
iv.	Environmentalist having in-depth knowledge	Member
	and Experience of 10 years of the subject.	
V.	Historian having knowledge of the region & having	Member
	10 years experience in the field.	
vi.	Natural historian having 10 years experience in the field.	Member
vii.	Chief Planner, Town & Country Planning Organization	Member
viii.	ChiefTown Planner, MCD	Member
ix.	Commissioner (Plg.), DDA	Member
X.	Chief Architect, NDMC	Member
×i.	Representative of DG, Archeological Survey of India	Member
×ii.	Secretary, Delhi Urban Art Commission	Member Secretary
×iii	The Committee shall have the power to co-opt up to three a	dditional members who may h

The Committee shall have the power to co-opt up to three additional members who may have XIII. related experience.

The tenure of the Chairman and Members of other than Government Department/Local Bodies xiv. shall be three years.

1.15 The terms of reference of the Committee shall inter alia be:

(i) To advice the Commissioner, MCD/Vice Chairman DDA/Chairman NDMC whether develop ment permission to be granted under this Building Bye-Laws No. 23.3 and the conditions of permis sion.

(i) to prepare a supplementary list of heritage sites, which include buildings artifacts, structures, streets, areas, precincts of historic aesthetic, architectural, cultural, or environmental significance and a supplementary list of natural feature areas of environmental significance, scenic beauty including but not restricted to sacred groves, hills, hillocks, water bodies (and the areas adjoining the same), open areas, wooded areas, points, walks, rides, bridle paths etc. to which this Building Bye-law would apply.

(ii) To advise whether any relaxation, modification, alteration, or variance of any of the Building Byelaws is called for;

(iii) To frame special regulations/ guidelines for precincts and if necessary for natural feature areas to advise the Commissioner, MCD/Vice-Chairman DDA/Chairman, NDMC regarding the same; (iv) To advise whether to allow commercial / office/hotel use in the (name the areas) and when to terminate the same:

(v) To advise the Commissioner, MCD/ Vice-Chairman DDA/Chairman, NDMC in the operation of this Building Bye-law to regulate or eliminate/erection of outside advertisements/ bill boards/street furniture:

(vi) To recommend to the Commissioner, MCD/Vice-Chairman DDA/Chairman, NDMC guidelines to be adopted by those private parties or public/ government agencies who sponsor beautification schemes at heritage sites;

(vii) To prepare special designs and guidelines/ publications for listed buildings, control of height and essential façade characteristics such as maintenance of special types of balconies and other heritage items of the buildings and to suggest suitable designs adopting appropriate materials for replace ment keeping the old form intact to the extent possible; (viii) To appear guidelines relating to design elements and conservation principles to be adhered to and to prepare other guidelines for the purposes of this Regulation; (ix) To advise the Commissioner, MCD/Vice-Chairman DDA/Chairman, NDMC on any other issues as may be required from time to time during the course of scrutiny of development permissions and in overall interest of heritage/conservation; (x) To appear before the Government either independently or through or on behalf of the Com missioner, MCD/Vice-Chairman DDA/Chairman, NDMC in cases of Appeals under DDA/MCD/ NDMC Act in cases of listed buildings / heritage buildings and listed precincts/ heritage precincts and listed natural feature areas.

- 1.16 Implications of Listing as Heritage Buildings: The Regulations do not amount to any blanket preven from Commissioner, MCD/Vice-Chairman DDA/Chairman, NDMC and Heritage Conservation Committee from heritage point of view.
- 1.17 Ownership not affected: Council or Heritage Conservation Committee. The Regulations do not affect the ownership or us taken to ensure that the development permission relating to these buildings is given with 60 days.

tion of demolition or of changes to Heritage Buildings. The only requirement is to obtain clearance

Sale and purchase of Heritage Buildings does not require any per mission from Municipal Corporation of Delhi / Delhi Development Authority/ New Delhi Municipal age. However, such usage should be in harmony with the said listed precincts/ buildings. Care will be

9.7 Extracts from "Master Plan for Delhi—With the Perspective For The Year 2021"

9.7.1 CONSERVATION OF BUILT HERITAGE

Delhi is a historical city, whose remnants are spread right from Mehrauli to Shahjahanabad having large number of monuments scattered all over Delhi. The built heritage of Delhi is an irreplaceable and nonrenewable cultural resource. Besides being part of life for many, it has educational, recreational and major tourism potential. It enhances Delhi's environment, giving it identity and character. It encompasses culture, lifestyles, design, materials, engineering and architecture.

The Heritage Resources include symbols of successive civilizations and cities that came up over the millennia, historic buildings and complexes, historical gardens, water engineering structures and their catchments, the remains of fortified citadels, places for worship and for the deceased, historic cities and villages, unearthed heritage and their components.

The surveys conducted by the DDA & INTACH identify 1208 historical monuments in Delhi of which the Archeological Survey of India has declared 170 monuments as protected. In addition to these MCD, NDMC and the State Archaeological Department have published lists of Heritage Buildings.

9.7.2 CONSERVATION STRATEGY

The agencies concerned with the protection of Delhi's Built Heritage are ASI, GNCTD, State Archaeology Department, NDMC, MCD, Cantonment Board and DDA.

Built heritage of Delhi needs to be protected, nourished and nurtured by all citizens and passed on to the coming generations. It is suggested that with the aim of framing policies and strategies for conservation, appropriate action plans may be prepared by all the agencies. These should include promotion of conservation of the civic and urban heritage, architecturally significant historical landmarks, living monuments, memorials and historical gardens, riverfront, city wall, gates, bridges, vistas, public places, edicts and the ridge.

It is recommended that these should be suitably incorporated while preparing layout plans / schemes. In case of major monuments it is necessary that the surrounding area should be identified in the layout / detail plan, and should have building controls in relation to height, material and spread of the monuments.

It will also be necessary to maintain close interaction and coordination between all these agencies keeping in view the following objectives and requirements.

i. Maintain and update a database.

ii. Develop organizational capacity for heritage management.

iii. Define all the applicable terms.

iv. Listing of Heritage Buildings based on the following criteria:

(a) The age of the building;

(b) Its special value for architectural or cultural reasons or historical periods;

(c) Its relevance to history;

(d) Its association with a well-known character or event;

(e) Its value as part of a group of buildings;

(f) The uniqueness of the building or any object or structures fixed to the building or

forming part of the land and comprised within the curtilage of the building. v. Prepare guidelines for development, redevelopment, additions alterations, repairs, renova tions and reuse of the heritage buildings. vi. Implementing programmes for education and awareness.

9.7.3 HERITAGE ZONES

Heritage Zone is an area, which has significant concentration, linkage or continuity of buildings, structures, groups or complexes united historically or aesthetically by plan or physical development. The following areas have been identified as Heritage Zones as indicated in the Zonal Plan:

i. Specific heritage complex within Walled City of Delhi, Shahjahanabad.

ii. Specific heritage complex within Lutyens Bungalow Zone.

iii. Specific heritage complex within Nizamuddin and Humayun's Tomb Complex.

iv. Specific heritage complex within Mehrauli area.

v. Specific heritage complex within Vijay Mandal - Begumpur - Sarai Shahji - Lal Gumbad.

vi. Specific heritage complex within Chirag Delhi. However more areas can be added to this list based on studies by concerned agencies.

9.7.4 ARCHAEOLOGICAL PARK

Archaeological Park is an area distinguishable by heritage resource and land related to such resources, which has potential to become an interpretive and educational resource for the public in addition to the value as a tourist attraction.

All decisions regarding Built Heritage in general and Archeological Parks in particular should be based on evaluation of the pertinent aspects like form and design, materials and substance, use and function, traditions and techniques, location and setting, spirit and feeling and other internal and external factors. The following areas have been designated as Archaeological Parks:

i. Mehrauli Archaeological Park.

ii. Tughlaquabad Archaeological Park.

iii. Sultan Garhi Archaeological Park.

Other areas can be added to the list on the basis of studies.

9.7.5 SPECIAL CONSERVATION PLANS

Each local body / land owning agency should formulate "Special Development Plans" for the conservation and improvement of listed heritage complexes and their appurtenant areas. Alteration or demolition of any listed heritage building is prohibited without the prior approval of the Competent Authority. The development plans / schemes for such areas shall conform to the provisions, in respect of Conservation of Heritage Sites including Heritage Buildings, Heritage Precincts and Natural Feature Areas.

Functions of the Commission

- (1) It shall be the general duty of the Commission to advise the Central Government in the mat ter of preserving, developing and maintaining the aesthetic quality of urban and environmental de sign within Delhi and to provide advice and guidance to any local body in respect of any project of building operations or engineering operations or any development proposal which affects or is likely to affect the sky-line or the aesthetic quality of surroundings or any public amenity provided therein.
 (2) Subject to the provisions of sub-section (1), it shall be the duty of the Commission to scrutinise, approve, reject or modify proposals in respect of the following matters, namely :-
 - (a) development of district centres, civic centres, areas earmarked for Government administrative buildings and for residential complexes, public parks and public gardens;
 - (b) re-development of the area within the jurisdiction of New Delhi Municipal Committee including Connaught Place Complex and its environs, Central Vista, the entire bungalow area of Lutyen's New Delhi, and such other areas as the Central Government may, by notification in the Official Gazette, specify;
 - (c) plans, architectural expressions and visual appearance of new buildings in the centres, areas, parks and gardens specified in clauses (a) and (b) including selections of models or statues and fountains therein;
 - (d) re-development of areas in the vicinity of Jama Masjid, Red Fort, Qutab, Humayun's Tomb, Old Fort, Tuglakabad and of such other places of historical importance as the Central Government may, by notification in the Official Gazette, specify;
 - (e) conservation, preservation and beautification of monumental buildings, public parks and public gardens including location or installation of statues or fountains therein;
 - (f) under-passes, over-passes and regulations of street furniture and hoardings;
 - (g) location and plans of power houses, water towers, television and other communication towers and other allied structures;
 - (h) any other project or lay-out which is calculated to beautify Delhi or to add to its cultural vitality
 - or to enhance the quality of the surroundings thereof;
 - (i) such other matters as may be prescribed by rules.

Explanation - for the purposes of this sub-section, ---

- (i) "civic centre" means the Headquarters of a local body comprising therein, its office buildings and buildings intended for cultural activities;
- (ii) "Connaught Place Complex" means the area comprising Connaught Place and its extension measuring approximately 140 hectares, being the area described as Zone D-I (Revised) in the Delhi Master Plan;
- (iii) "district centre" means a self-contained unit created in the Delhi Master Plan comprising areas for retail shopping, general business, commercial and professional offices, forwarding, booking and Government offices, cinemas, restaurants and other places of entertainment.
- (3) Without prejudice to the provisions contained in sub-section (1) and sub-section (2), the Commission may suo motu promote and secure the development; re-development or beautification of any areas in Delhi in, respect of which no proposals in that behalf have been received from any local body.

9.9 Extracts from WAQF Act of 1995

Refer The WAQF ACT, 1995 (43 of (1995), 22nd November 1995 for detailed information.

9.10 Extracts from The Cantonments Act of 2006

MASTER PLAN HERITAGE COMPREHENSIVE

An Act to consolidate and amend the law relating to the administration of cantonments with a view to impart greater democratisation, improvement of their financial base to make provisions for developmental activities and for matters connected therewith or incidental thereto.

64. Discretionary functions of Board.

(1) A Board may, within the cantonment, make provision for-

(i) laying out in areas, whether previously built upon or not, new streets, and acquiring land for that purpose

and for the construction of buildings, and compounds of buildings, to abut on such streets;

(ii) constructing, establishing or maintaining public parks, gardens, offices, dairies, bathing or washing places, drinking fountains, tanks, wells and other works of public utility;

(iii) reclaiming unhealthy localities;

(iv) furthering educational objects by measures other than the establishment and maintenance of primary schools:

(v) setting up or supporting higher schools, colleges and vocational, professional and special education;

(vi) constructing, and maintaining works and structures, including rainwater harvesting, for providing supply of water for public and private purposes;

(vii) constituting, maintaining and managing supply and distribution of electricity, including by exploiting nonconventional energy sources, to public and private premises;

(viii) taking a census and granting rewards for information which may tend to secure the correct registration of vital statistics;

(ix) making a survey;

(x) giving relief on the occurrence of local epidemics, floods, famines or other natural calamities by the establishment or maintenance of relief work or otherwise;

(xi) securing or assisting to secure suitable places for the carrying on of any offensive dangerous or obnoxious trade, calling or occupation;

(xii) establishing and maintaining a farm or other place for the disposal of sewage;

(xiii) constructing, subsidizing or guaranteeing tramways or other means of locomotion, and electric lighting or electric power work;

(xiv) establishing and maintaining cattle pounds;

(xv) arranging for civic reception with prior approval of the Officer Commanding the Station;

(xvi) providing housing accommodation for any class of inhabitants;

(xvii) conservation and maintenance of ancient and historical monuments, archaeological sites and remains or place of public importance in the cantonment;

(xviii) developing land resources under the management of the Board;

(xix) preparing and implementing group housing schemes;

(xx) establishing and undertaking remunerative projects;

(xxi) developing small-scale and cottage industries;

(xxii) developing expertise in different areas of urban governance and local self-government to and able to provide consultancy to other Municipal and Development Authorities;

(xxiii) adopting any measure, other than a measure specified in section 62 or in the foregoing provisions of this section likely to promote the safety, health or convenience of the inhabitants of the cantonment;

(xxiv) establishing and maintaining or supporting libraries, museums, art galleries, botanical or zoological collections;

(xxv) establishing and maintaining or supporting stadia, gymnasia, akharas and places for sports and games;

(xxvi) establishing theatres and cinemas;

(xxvii) organising and managing fairs and exhibitions;

(xxviii) constructing and maintaining:-

(a) rest-houses;

(b) poor-houses;

(c) infirmaries;

(d) children#s home;

(e) houses for deaf and dumb and for disabled and handicapped children;

(f) shelters for destitute and disabled persons;

(g) asylums for persons of unsound mind;

(h) old age homes;

(i) working women#s hostels;

(xxix) establishing and managing chemical or bacteriological laboratories for the examination or analysis of water, food and drugs for the detection of diseases or research connected with the public health or medical relief;

(xxx) providing relief to destitute and disabled persons; (xxxi) establishing and maintaining veterinary hospitals; (xxxii) constructing and maintaining warehouses and godowns; (xxxiii) constructing and managing garages, sheds and stands for vehicles and cattle sheds; (xxxiv) constructing and managing community halls and convention halls; (xxxv) holding seminars, workshops, public debates, and similar activities particularly on issues and rules and regulations of civic importance.

Explanation.-For the purposes of clause (xvii)-

(a) "conservation" means the supervision, management and maintenance of a place to retain its historical, architectural, aesthetic or cultural significance or of environment and includes the protection, improvement, preservation, restoration, reconstruction and adoption or a combination of more than one of these activities, and the use of such place in a way that ensures the social as well as economic benefits; (b) "ancient and historical monuments, archaeological sites and remains or place of public importance" include buildings, artefacts, structures, areas, or precincts of historical or aesthetical or educational or scientific or cultural or environmental significance, and those natural features of environmental significance or scenic beauty, as may be declared by the Board.

(2) A Board may, either within or outside the cantonment, make provision for the doing of anything on which expenditure is declared by the Central Government, or by the Board with the sanction of the Central Government, to be an appropriate charge on the cantonment fund or the cantonment development fund.

9.11 The Ancient Monuments and Archaeological Sites and Remains (Amendment) Bill, 2017

Bill Summary

- The Ancient Monuments and Archaeological Sites and Remains (Amendment) Bill, 2017 was introduced in Lok Sabha on July 18, 2017 by the Minister of Tourism and Culture, Dr. Mahesh Sharma. The Bill amends the Ancient Monuments and Archaeological Sites and Remains Act, 1958.
- Construction in 'prohibited areas': The Act defines a 'prohibited area' as an area of 100 meters around a protected monument or area. The central government can extend the prohibited area beyond 100 meters. The Act does not permit construction in such prohibited areas, except under certain conditions. The Act also prohibits construction in 'prohibited areas' even if it is for public purposes.
- The Bill amends this provision to permit construction of public works in 'prohibited areas' for public purposes.
- Definition of 'public works': The Bill introduces a definition for 'public works', which includes the construction of any infrastructure that is financed and carried out by the central government for public purposes. This infrastructure must be necessary for public safety and security and must be based on a specific instance of danger to public safety. Also, there should be no reasonable alternative to carrying out construction in the prohibited area.
- Procedure for seeking permission for public works: As per the Bill, the relevant central government department, that seeks to carry out construction for public purposes in a prohibited area, should make an application to the competent authority.
- If there is any question related to whether a construction project qualifies as 'public works', it will be referred to the National Monuments Authority. This Authority, will make its recommendations, with written reasons, to the central government. The decision of the central government will be final.
- If the decision of the central government differs from that of the Authority, it should record its reasons ٠ in writing.
- This decision should be communicated by the competent authority, to the applicant, within 10 days of receiving it.
- Impact assessment of proposed public works: The Bill empowers the National Monuments Authority to consider an impact assessment of the proposed public works in a prohibited area, including its (i) archaeological impact; (ii) visual impact; and (iii) heritage impact.
- The Authority will make a recommendation, for construction of public works to the central government, only if it is satisfied that there is no reasonable possibility of moving the construction outside the prohibited area.

(Source: http://www.prsindia.org/uploads/media/Ancient%20Monuments%20and%20Archaeological%20Sites/Bill%20Summary%20 -%20Ancient%20Monuments%20%28Amendment%29%20Bill,%202017.pdf)

Reference list

Operational Guidelines for the Implementation of the World Heritage Convention, July 2012,

The Ancient Monuments and Archaeological Sites and Remains Act, 1958 (24 of 1958) as amended by the Ancient Monuments and Archaeological Sites and Remains (Amendment and Validation) Act, 2010(10 of 2010)

The Delhi Ancient and Historical Monuments and Archaeological Sites and Remains Act, 2004 Master Plan For Delhi - 2021

The Unified Building Bye Laws for Delhi 2016

DUAC Act Waqf Act 1995

The Cantonments Act, 2006 (CHAPTER IV DUTIES AND DISCRETIONARY FUNCTIONS OF BOARDS clause 64, XVII conservation and maintenance of ancient and historical monuments, archaeological sites and remains or place of public importance in the cantonment)



Delhi Urban Art Commission Tel: 24619593, 24618607, 24690821, 24636191, Fax: 24648970 Email: duac74@gmail.com Website: www.duac.org